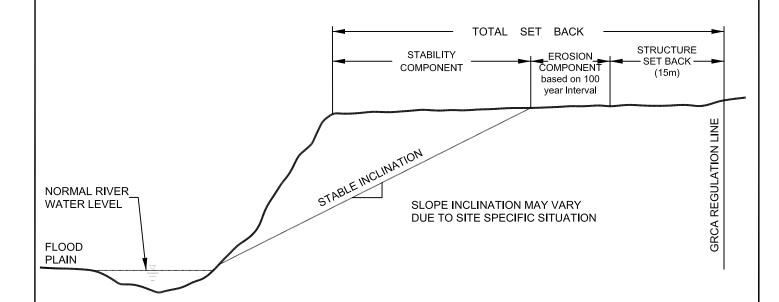


## SCHEDULE 4-4 COMMUNITY HEALTH AND SAFETY: SLOPE SETBACK

## OFFICIAL PLAN OF THE CITY OF BRANTFORD



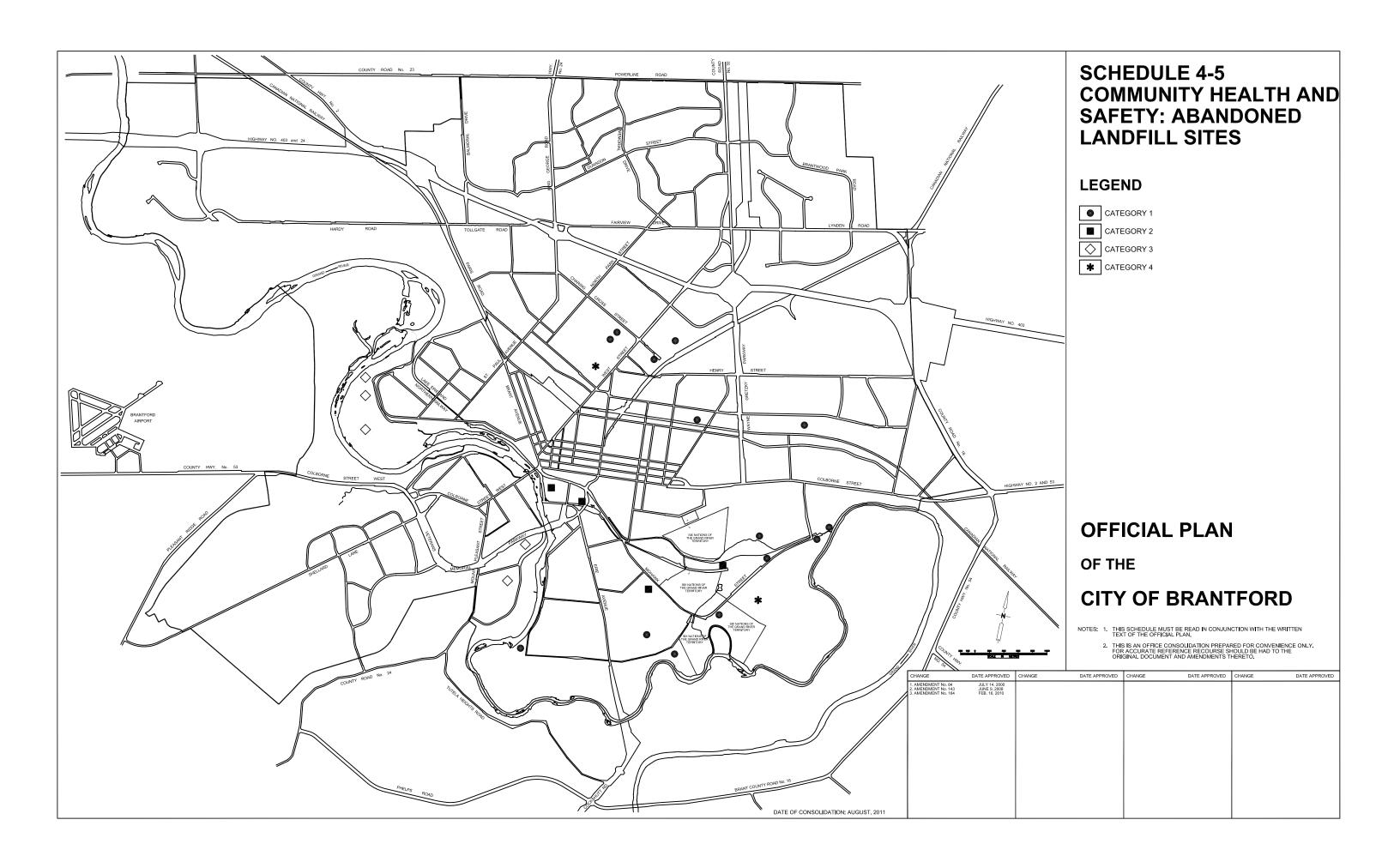
NOTES: 1. THIS SCHEDULE MUST BE READ IN CONJUNCTION WITH THE WRITTEN TEXT OF THE OFFICIAL PLAN.

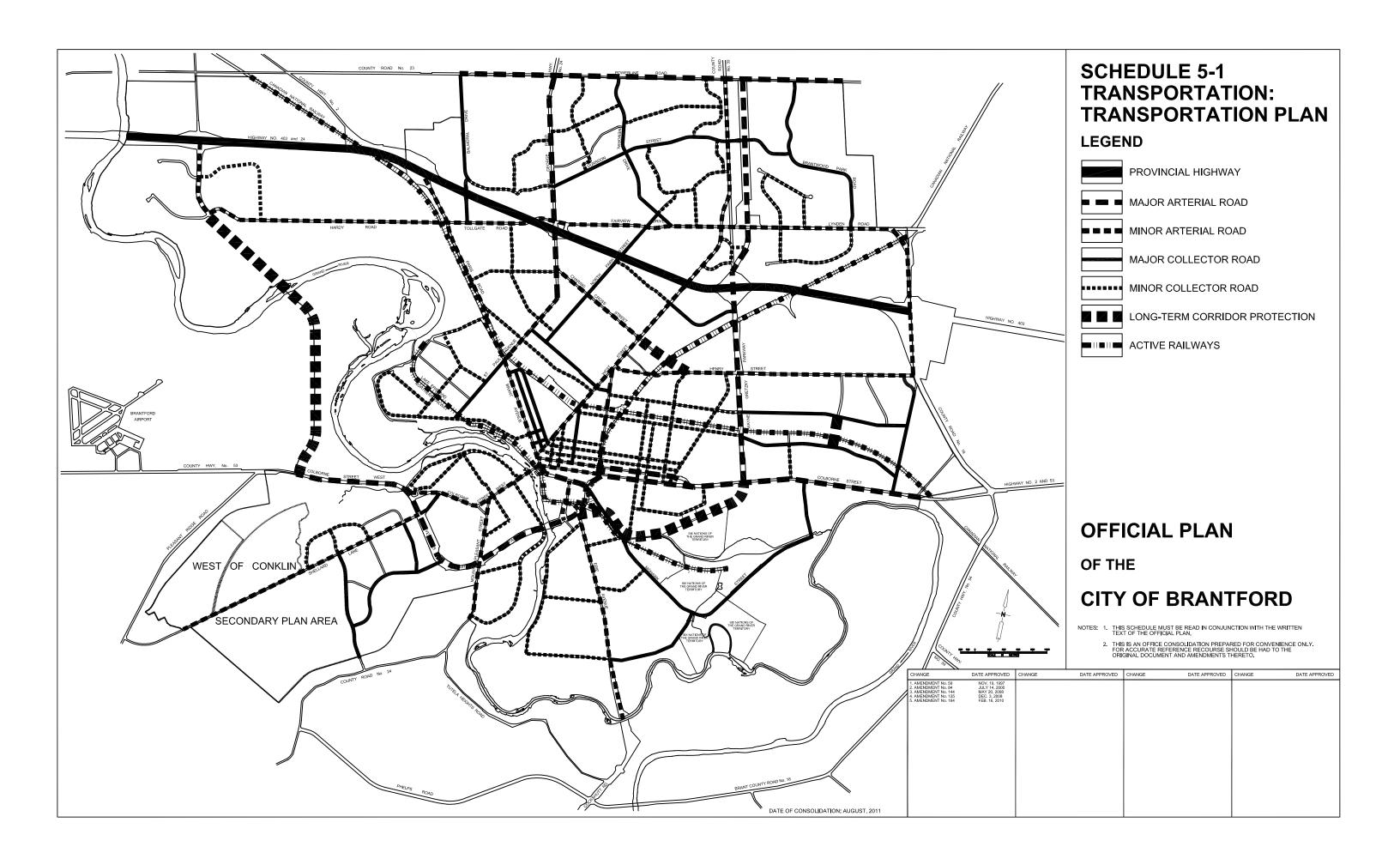
2. THIS IS AN OFFICE CONSOLIDATION PREPARED FOR CONVENIENCE ONLY. FOR ACCURATE REFERENCE RECOURSE SHOULD BE HAD TO THE ORIGINAL DOCUMENT AND AMENDMENTS THERETO.

CHANGE DATE APPROVED

1. MINISTER'S MODIFICATION No. 41 2. AMENDMENT No. 84 3. AMENDMENT No. 143

JUNE 21, 1988 JULY 14, 2000 JUNE 9, 2008



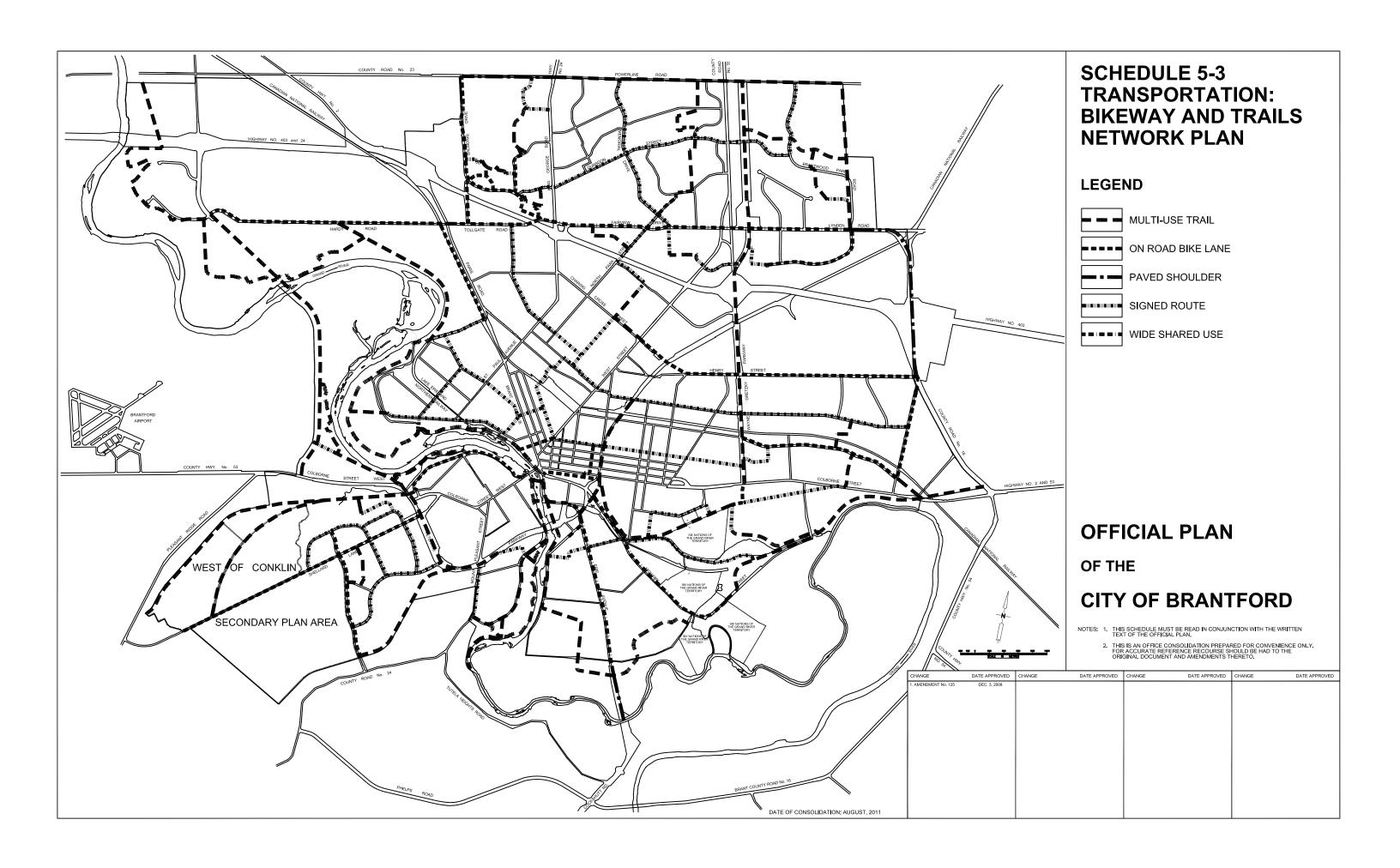


## SCHEDULE 5-2 TRANSPORTATION: ROAD WIDENNGS

OPA #84 July 14/00 OPA #59 Nov. 19/97 OPA #125 Dec. 3/08

ROAD	<u>LIMITS</u>	PROPOSED RIGHT-OF- WAY WIDTH (metres)
BALDWIN AVENUE	River Road to Erie Avenue	20
BALMORAL DRIVE	Myrtleville Drive to Power Line Road	26
BIRKETT LANE		20
WAYNE GRETZKY PARKWAY	North of Highway 403	60
CATHARINE AVENUE	Spalding Drive to Sherwood Drive	20
CHARING CROSS STREET	CNR to Henry Street	40
CLARENCE STREET	West Street to Colborne Street	26
COLBORNE STREET WEST	Oakhill Drive to Brant Avenue	26
CONKLIN ROAD		26
DUNSDON STREET	King George Road to Memorial Drive	26
EAGLE AVENUE	Foster Street to River Road	20
ERIE AVENUE	Market Street to Eagle Avenue Cayuga Street to City Limits	26
FAIRVIEW DRIVE	Highway 403 Ramps to Hayhurst Road/Memorial Drive to Park Road North	26
GARDEN AVENUE	Henry Street to Colborne Street East	26
GILKISON STREET	Brunswick Street to BSAR Overpass	20
GREY STREET	James Avenue to Rowanwood Avenue	26
GREY STREET	WGP to James; Rowanwood Avenue to Garden Avenue	26
HARDY ROAD		26

ROAD	<u>LIMITS</u>	PROPOSED RIGHT-OF- WAY WIDTH (METRES)
HENRY STREET	West Street to Wayne Gretzky Parkway/Middleton Street to Plant Farm Road	26
KING GEORGE ROAD	Kent Road to Fairview Drive	35
LOCKS ROAD	Lloyd Street to Colborne Street East	26
MARKET STREET SOUTH		26
MEMORIAL DRIVE	Harvest Lane to Evelyn Street/ Buckingham Street to Fairview Drive	26
MOHAWK STREET	Greenwich Street to Birkett Lane	20
MORTON AVENUE	Hill Avenue to Furzey Avenue	20
MT. PLEASANT STREET		26
MURRAY STREET	Grey Street to Elgin Street	20
NORTH PARK STREET	St. George Street to Dundas Street	20
OAK PARK ROAD	Highway 403 to City Limits	45
OAK PARK ROAD	Highway 403 Southerly	60
RAWDON STREET	Dalhousie Street to Colborne Street	20
RIVER ROAD	Marlene Avenue to Birkett Lane/ Aberdeen Avenue to Strathcona Avenue	20
SHELLARD LANE	Avenue	26
ST. PAUL AVENUE	Grand River Avenue to Dufferin Avenue	20
STANLEY STREET	CNR to Dalhousie Street	20
TOLLGATE ROAD	Highway 403 Overpass/King George Road	26
WEST STREET	Market Street to Clarence Street/Harris Avenue to Charing Cross Street/ Farrington Drive to Fairview Drive	26
WILKES STREET	Morrell Street to St. Paul Avenue	20



## **SCHEDULE 6**

**DELETED** 

OPA #192 Mar. 29/2016

