

Welcome

Public Information Centre No. 1

Northwest Municipal Services Expansion Environmental Assessments

18 January 2024, 5:00 - 7:00 PM





Why are we here?

Public Information Centre (PIC) No. 1




Key Dates

Notice of Commencement – April 13, 2023

PIC No. 1 – January 18, 2024

PIC No. 2 – Fall, 2024

Notice of Completion – End of 2024



Stay Engaged!

- ✓ Please sign in and take a comment sheet.
- ✓ Have a look at the project information on display and chat with the Project Team.
- ✓ Provide your feedback regarding the information presented.

Public Information Centre (PIC) Objectives



Present the study area and objectives.



Present the environmental assessment process.



Present environmental and technical background relevant to the development of servicing alternatives.



Receive feedback on the study process and servicing opportunities and constraints.

Additional project information can be found on the project website:

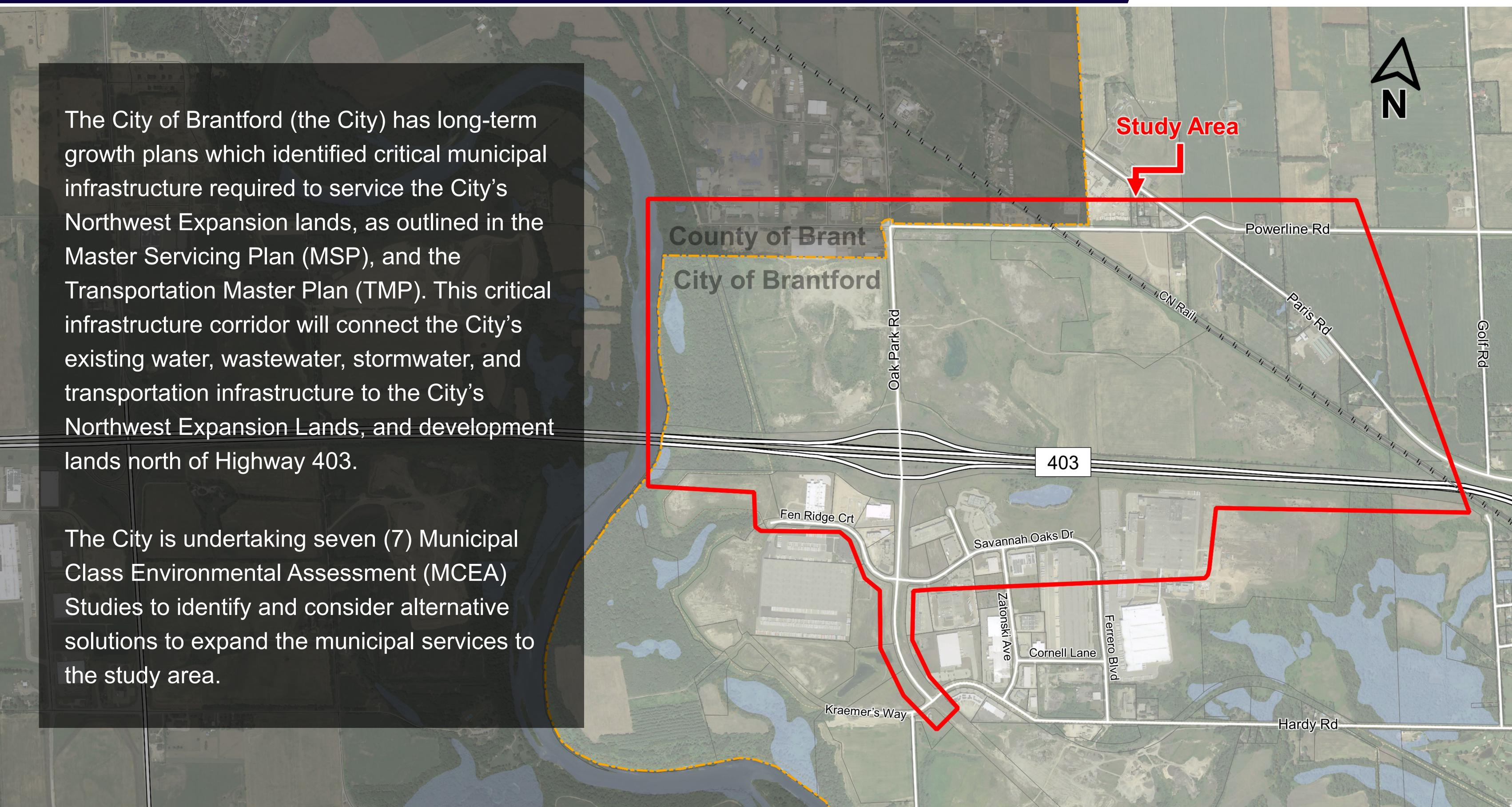
Brantford.ca/NWServicesExpansion





Northwest Municipal Services Expansion Environmental Assessments





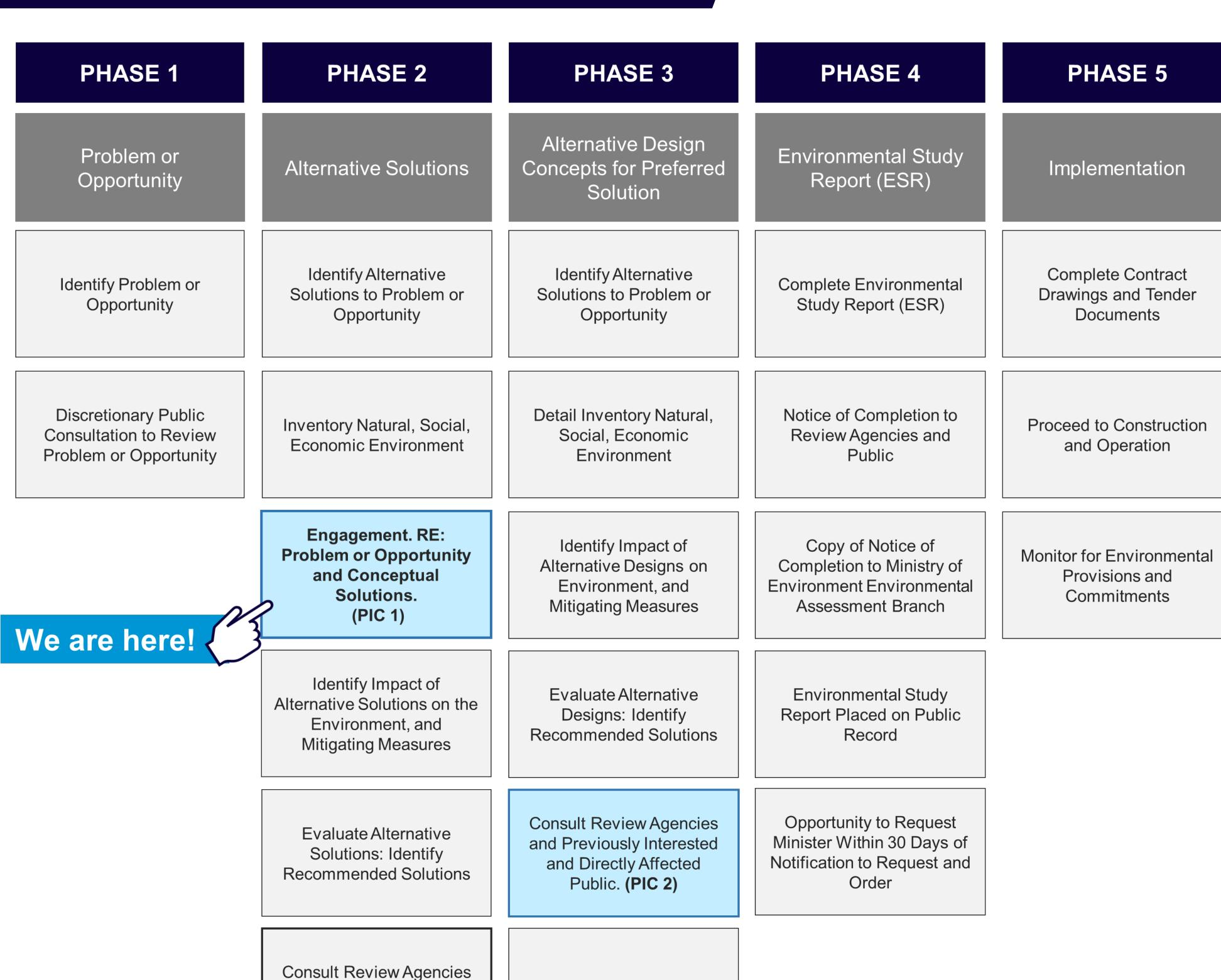


How is this study being conducted? Municipal Class Environmental Assessment Process



The Northwest Services Expansion
Environmental Assessments (EA) project is
comprised of the following Schedule B
(Phases 1-2) and Schedule C (Phases 1-4)
EA projects:

- Schedule B Projects
 - Oak Park Road Trunk Watermain
 - Powerline Road Trunk Watermain
 - Oak Park Road Trunk Sewer
 - Powerline Road Trunk Sewer**
 - Stormwater Management in Grand River Northwest Catchment
- Schedule C Projects
 - Oak Park Road Widening
 - Powerline Road Widening



Select Preferred Design

Preliminary Finalization of

Preferred Design

and Previously Interested

and Directly Affected Public

Select Preferred Solution



^{**}The Powerline Road Trunk Sewer project was added following Notice of Commencement to encourage development efficiencies north of Highway 403.

PIC No. 1 Objectives



✓ Includes

X Does Not Include

		PIC 1 Objective					
Project Name	Project MCEA Schedule	Opportunity & Constraints	Evaluation Methodology	Alternatives	Preferred Alternative	Design Concepts	Preferred Design Concepts
Oak Park Road Trunk Watermain	В					N/A	N/A
Powerline Road Trunk Watermain	В				X	N/A	N/A
Oak Park Road Trunk Sewer	В					N/A	N/A
Powerline Road Trunk Sewer	В				X	N/A	N/A
Stormwater Management in Grand River Northwest Catchment	В				X	N/A	N/A
Oak Park Road Widening	C					X	
Powerline Road Widening	C						X

Project Problem & Opportunity Statement





The Northwest Municipal Services Expansion Municipal Class Environmental Assessment (MCEA) studies will develop an optimized long-term municipal infrastructure strategy that supports existing users and future residential and employment growth opportunities in Brantford's northwest lands and that minimize potential impacts to the environment, existing utilities, and future land uses. There are opportunities to consider water, wastewater and transportation infrastructure improvements in an integrated manner through these MCEA studies.



Northwest Municipal Expansion Services Water Projects Oak Park Road Trunk Watermain Powerline Road Trunk Watermain Powerline Road Trunk Watermain Stormwater Project Stormwater Management in Grand River Northwest Catchment Wastewater Projects Oak Park Road Trunk Sewer Transportation Projects Oak Park Road Widening Powerline Road Widening Powerline Road Widening



Supporting Studies





Natural Heritage

• The desktop study was completed to identify natural heritage features within the study area, including but not limited to Species at Risk and potential for rare vegetation. The results of the study are used to guide the evaluation process, to identify potential mitigation requirements, and to confirm if additional investigations are required.



Stage 1 Archaeology

• The Stage 1 background study was completed to identify previously registered archaeological sites (with or without further archaeological potential), and to identify locations within the Study Area that exhibit archaeological potential. For any areas that exhibit archaeological potential, if impacted by project implementation, a Stage 2 archeological assessment will be conducted prior to construction.



Cultural Heritage

 The desktop study was completed to identify built heritage resources and cultural heritage landscapes within the study area. The results are used to guide the evaluation process and effort will be made to avoid negative impacts to the identified.



Geotechnical & Hydrogeological

• The desktop geotechnical and hydrogeological studies were completed to identify areas of bedrock, and the general subsurface material. The information provided are used to guide the evaluation process. Further geotechnical and hydrogeological investigation are underway and/or will be undertaken to support the stormwater technical analysis and the preliminary design of different project elements.





Project Opportunities and Constraints





Highway 403



- Highway 403 presents a major constraint for water / wastewater servicing. There is currently no water / wastewater infrastructure north of Highway 403. To expand services to the Northwest Expansion area, a water / wastewater infrastructure crossing of Highway 403 is required.
 - Water and wastewater infrastructure should avoid the highway interchange footprints.
 - Water and wastewater infrastructure must be 5 m below ground surface (bottom of ditch) under MTO right-of-way and will need to be constructed via tunneled method.
 - Construction work areas must be 14 m away from MTO right-of-way, with potential exception for integration of stormwater drainage infrastructure.
- Interchange upgrades (including ramp and lane configuration changes) required to accommodate growth and improve traffic operations.





Powerline Road - Hydro Corridor



- Powerline Road is a constrained hydro corridor with infrastructure from Hydro One and GrandBridge Energy on the north and south sides of the road.
- It is costly to move the hydro infrastructure, therefore presenting challenges for road widening and construction of water / wastewater infrastructure.
 - Hydro towers require a 10 m radial construction setback, and 15 m radial maintenance setback.
 - Hydro poles require a 3 m setback.
- To minimize the interaction with hydro infrastructure, the Powerline Road trunk watermain and trunk sewer projects will follow the future preferred Powerline Road alignment.

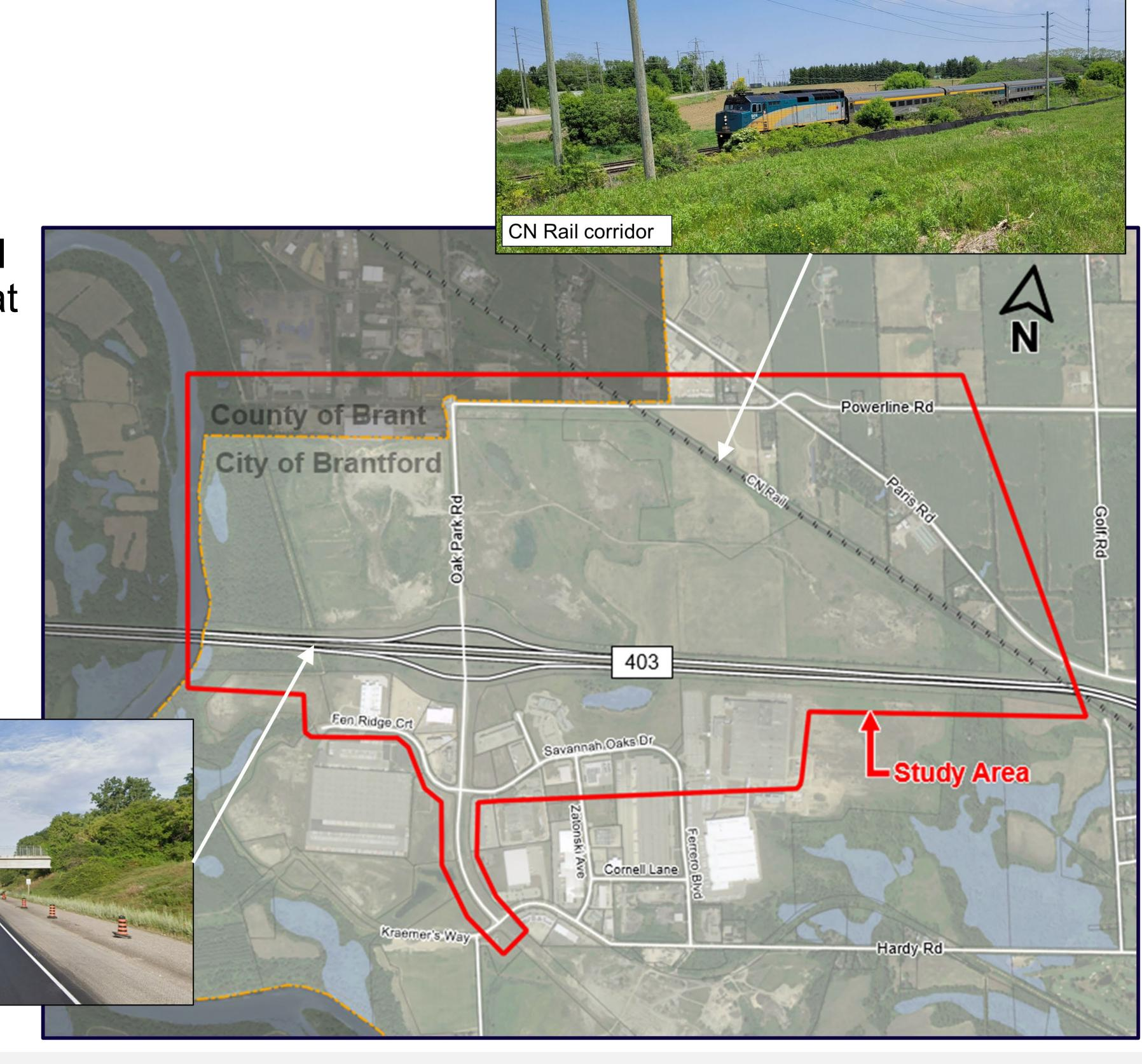




Other Infrastructure



- The Canadian National Railway (CN Rail) runs through the study area.
 - The water / wastewater infrastructure will require tunneling beneath the railway to avoid service disruption.
 - Existing at-grade railway crossing is in close proximity to hydro infrastructure. Consideration will be made for a road realignment at the crossing that may accommodate future grade separation protection.
- There is a pedestrian bridge over Highway 403; construction of the water / wastewater / Stormwater infrastructure need to avoid the pedestrian bridge and / or accommodate appropriate construction mitigations.

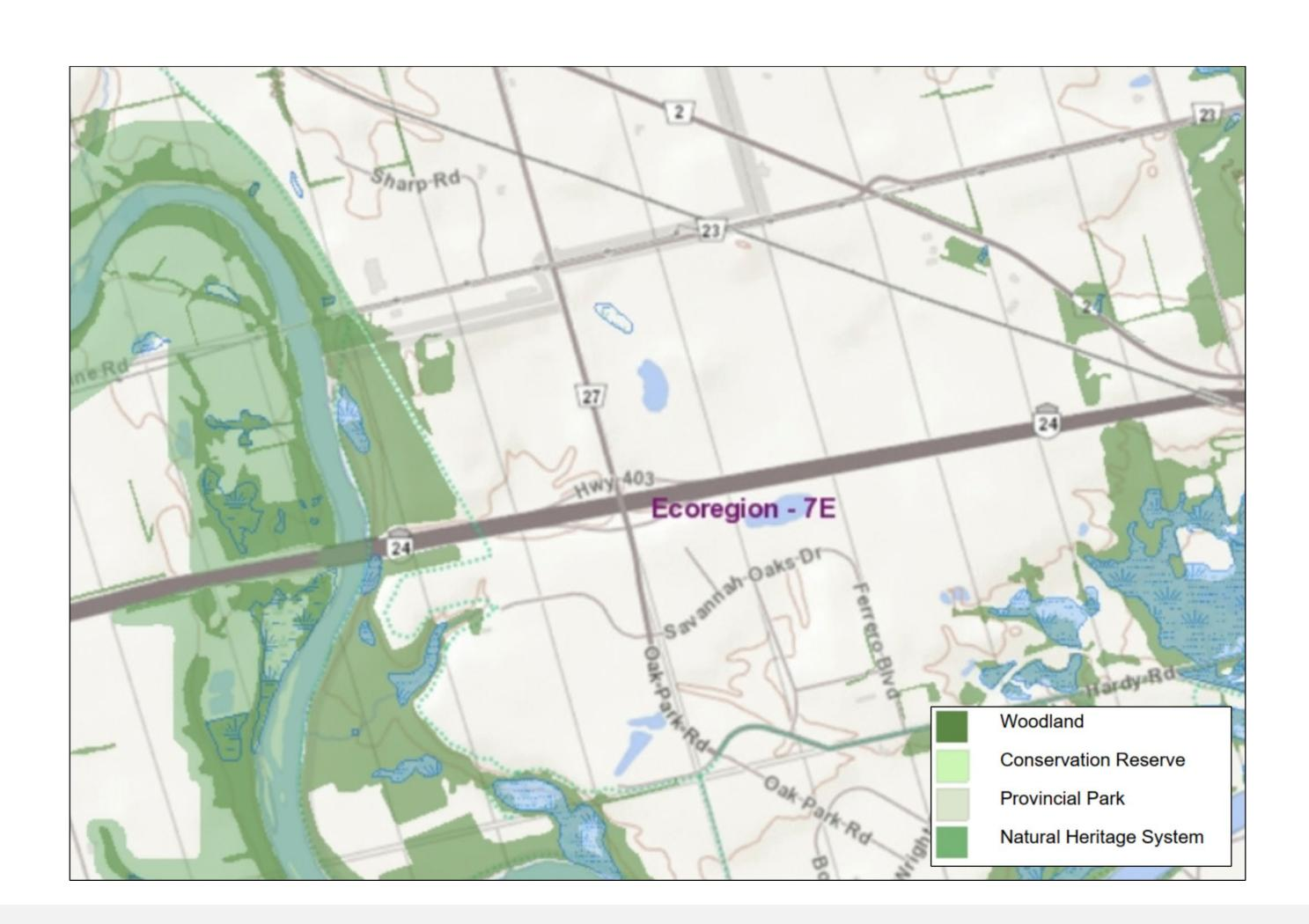


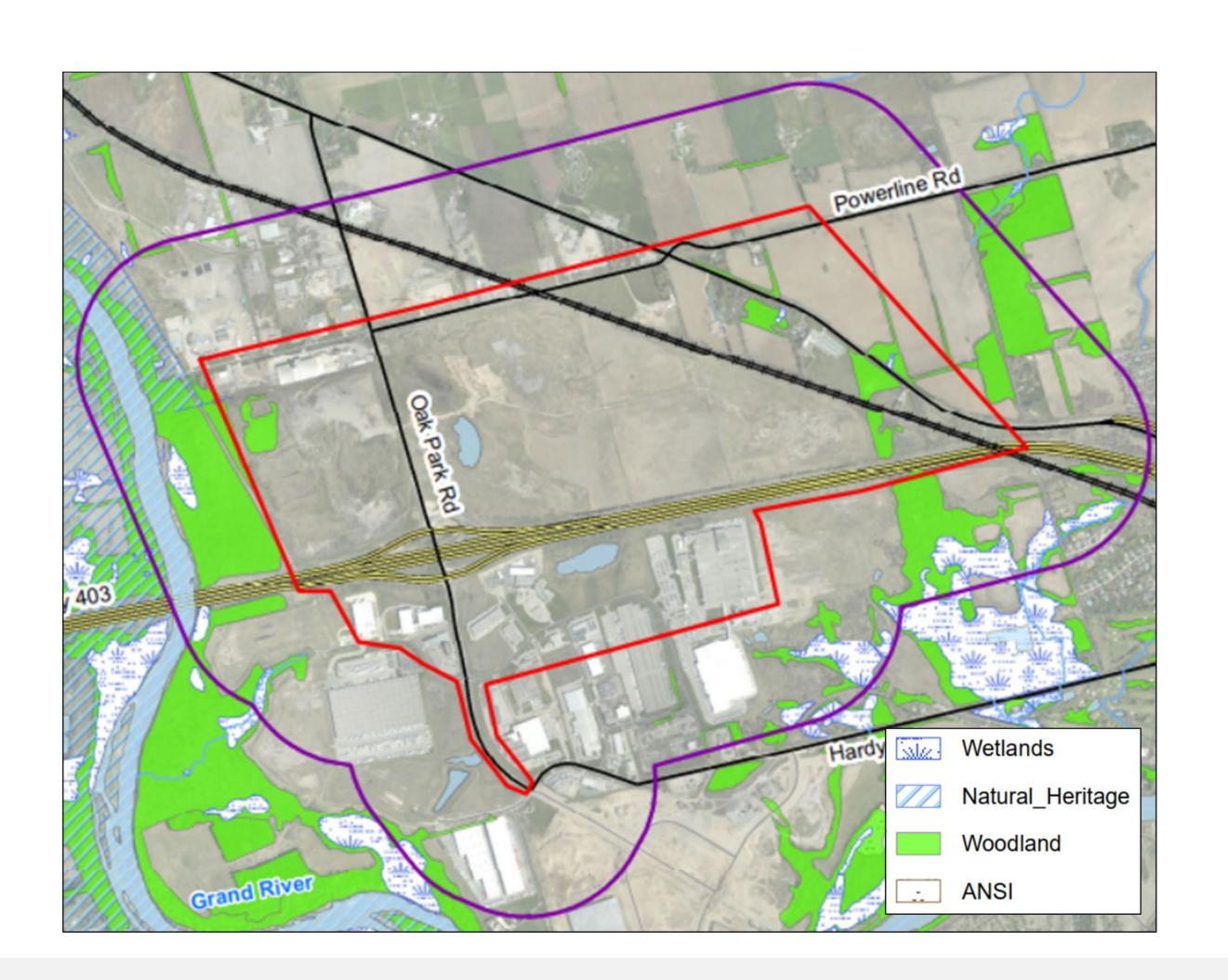


Natural Environment



- Majority of the Study Area is a former gravel pit, with no stormwater servicing north of Highway 403; all water infiltrates on the undeveloped site.
- The study area is within a vulnerable aquifer and a high groundwater recharge area. It is in close proximity to several Provincially Significant Wetlands to the west and southeast of the site.
- There is Grand River Conservation Authority land on the west side of the site, to the east of the Grand River. This land also represents a Provincially Significant Woodland.
- The stormwater solution will ensure adequate erosion protection and may require quantity and quality controls.



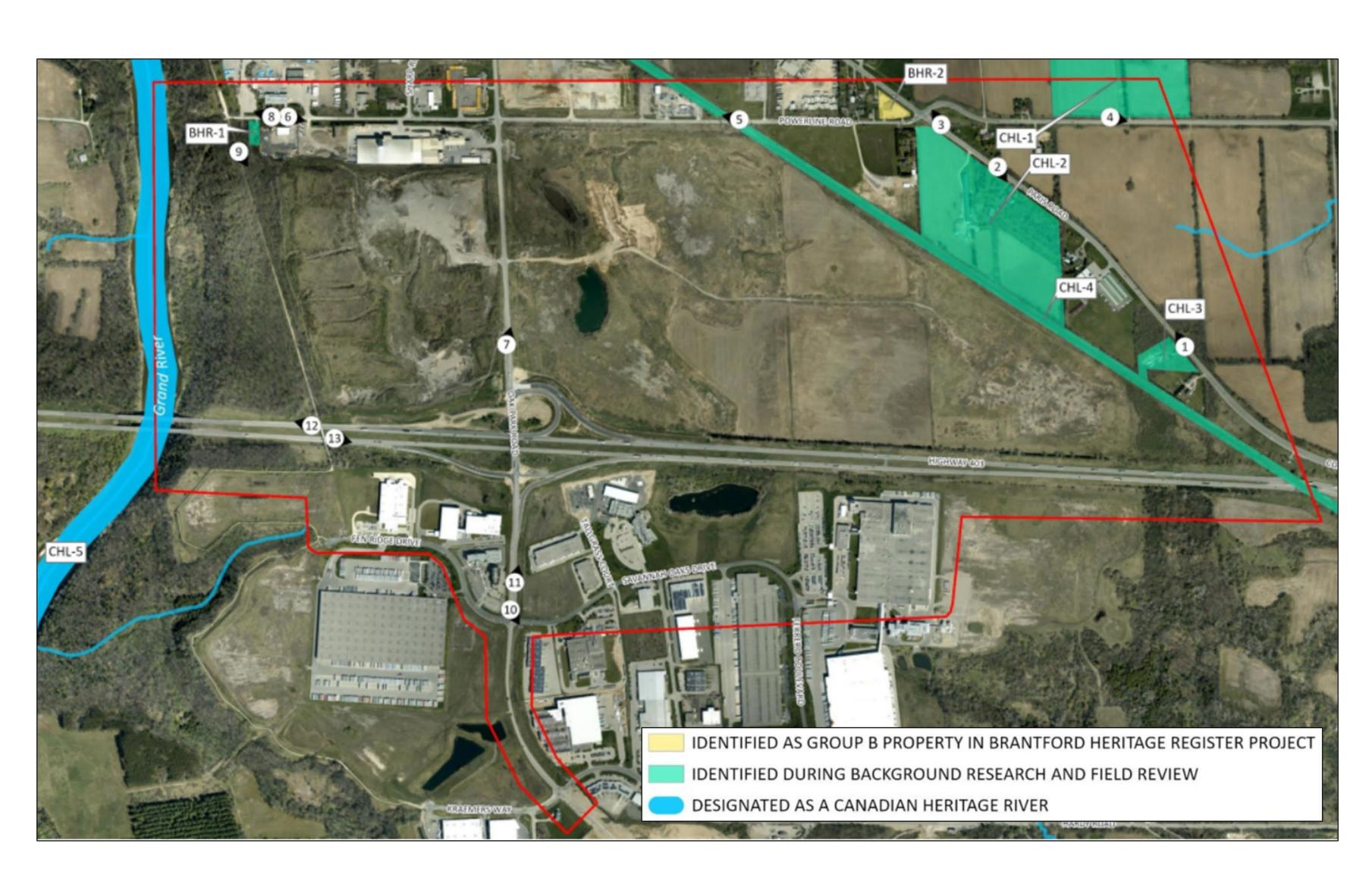




Cultural Heritage



- Cultural Heritage Landscape features include the SC Johnson Trail, the Grand River, and the CN Rail
- Built Heritage Resources include the Olde School on the northwest corner of Paris Road and Powerline Road, and a property on Powerline Road near the SC Johnson Trail.
- Majority of the study area has no archaeological potential, with the exception of the GRCA lands surrounding the Grand River and some properties near the intersection of Paris Road and Powerline Road.








Study Area Conditions



- Majority of the Study Area is a former gravel pit, with all stormwater currently infiltrating on site. There is significant regrading activities ongoing to enable future development of the site.
- Stormwater runoff from the new development and lands to the north, including County of Brant lands, will be managed; this will involve the introduction of a new stormwater outlet.
- There is currently no water / wastewater servicing for this Development.
- There are no transit routes or active transportation facilities along existing roadways in the study area.

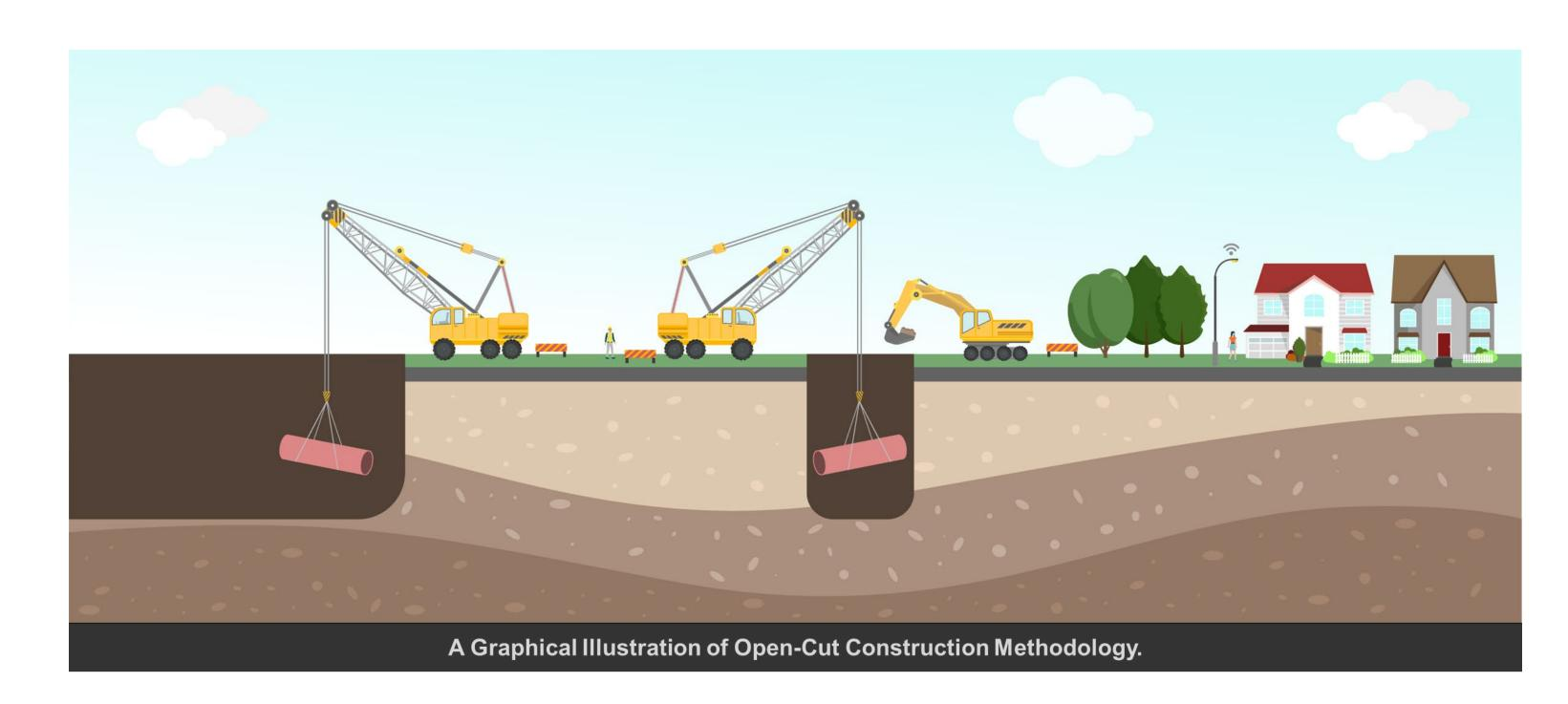


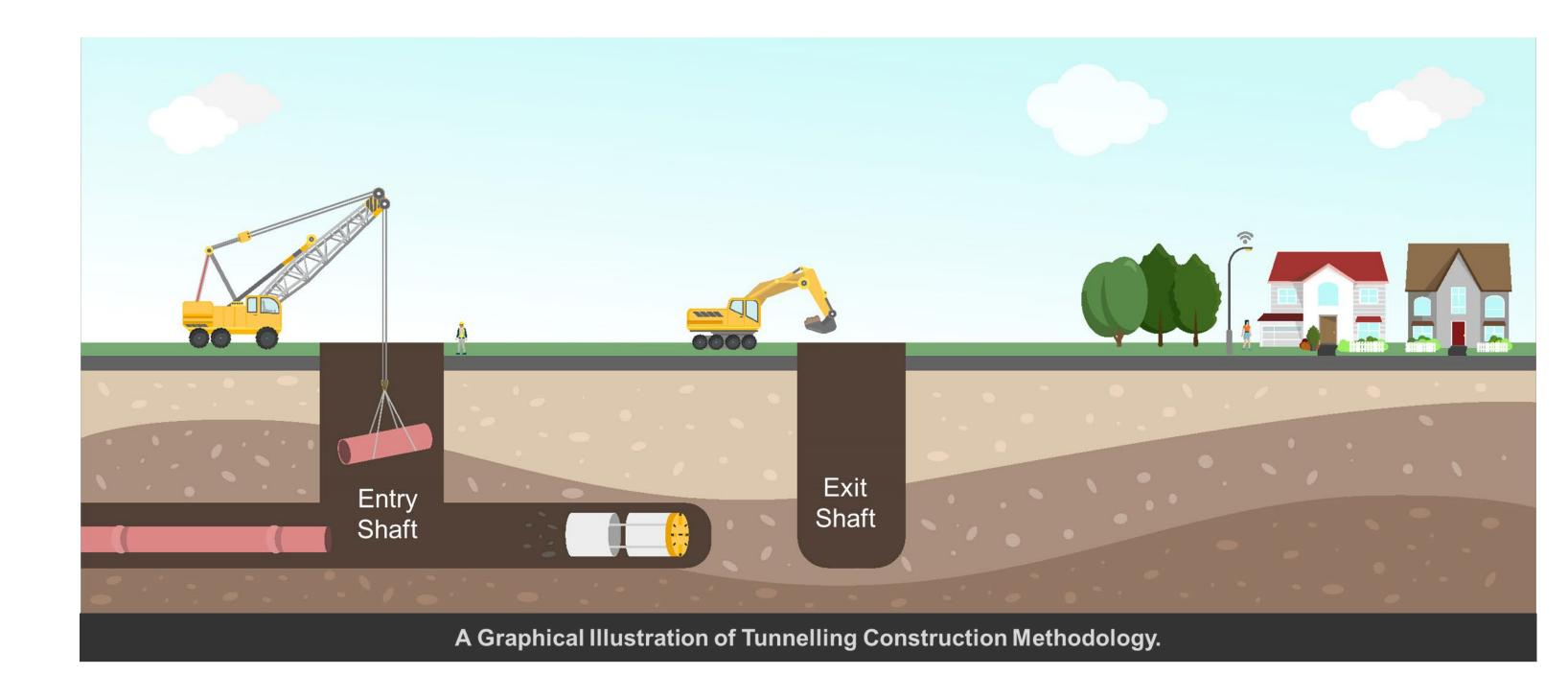


Construction Considerations



- A variety of construction methods may be employed for water / sewer infrastructure, including both opencut and tunneled construction.
- Tunneling will be used under significant infrastructure (Highway 403 and CN Rail)
- When sewer depths exceed 10 m below ground surface, tunneling may be used as open-cut construction becomes difficult and expensive beyond 10 m.
- Development requires identification of an appropriate management strategy to safely manage stormwater flows while addressing watershed quantity and quality requirements
 - Private grading and drainage integration through development
 - Identifying appropriate outlet location; downstream impacts, needs for external stormwater infrastructure, land acquisition







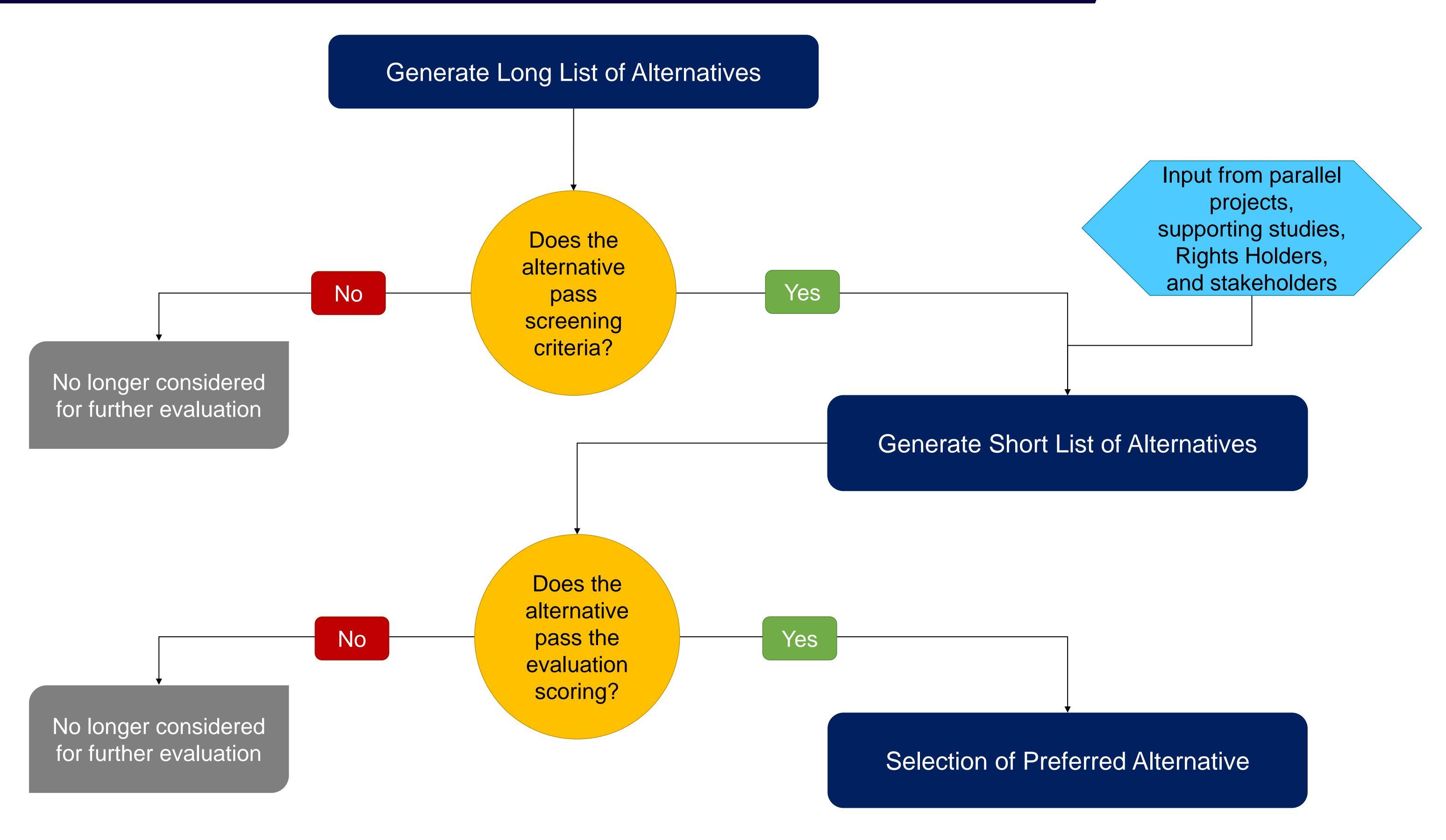
Evaluation Process





Evaluation Process Overview









Water / Wastewater Projects





Water / Wastewater Problem & Opportunity Statements



Northwest Municipal Expansion Services

Water Projects

Oak Park Road Trunk Watermain

Identify and develop the preferred trunk watermain alignment that will provide the core water servicing link connecting the existing water system south of Highway 403 to the northwest lands, with consideration for potential future trunk water infrastructure and water system improvements, service area expansions, and the potential impacts of climate change on future water needs.

Powerline Road Trunk Watermain

Identify and develop the preferred trunk watermain alignment that will support growth in the Northwest Expansion Lands with consideration for potential future trunk water infrastructure and water system improvements, service area expansions, and the potential impacts of climate change on future water needs.

Stormwater Project

Stormwater Management in Grand River Northwest Catchment

Wastewater Projects

Oak Park Road Trunk Sewer

Identify and develop the preferred trunk wastewater sewer alignment that will provide the core wastewater servicing link to the existing wastewater system south of Highway 403 to the northwest lands, with consideration for potential future service area expansions, and the potential impacts of climate change on future wastewater flows.

Powerline Road Trunk Sewer

Identify and develop the preferred trunk watermain alignment that will support growth in the Northwest Expansion Lands with consideration for potential future trunk sewer infrastructure and wastewater system improvements, service area expansions, and the potential impacts of climate change on future wastewater flows.

Transportation Projects

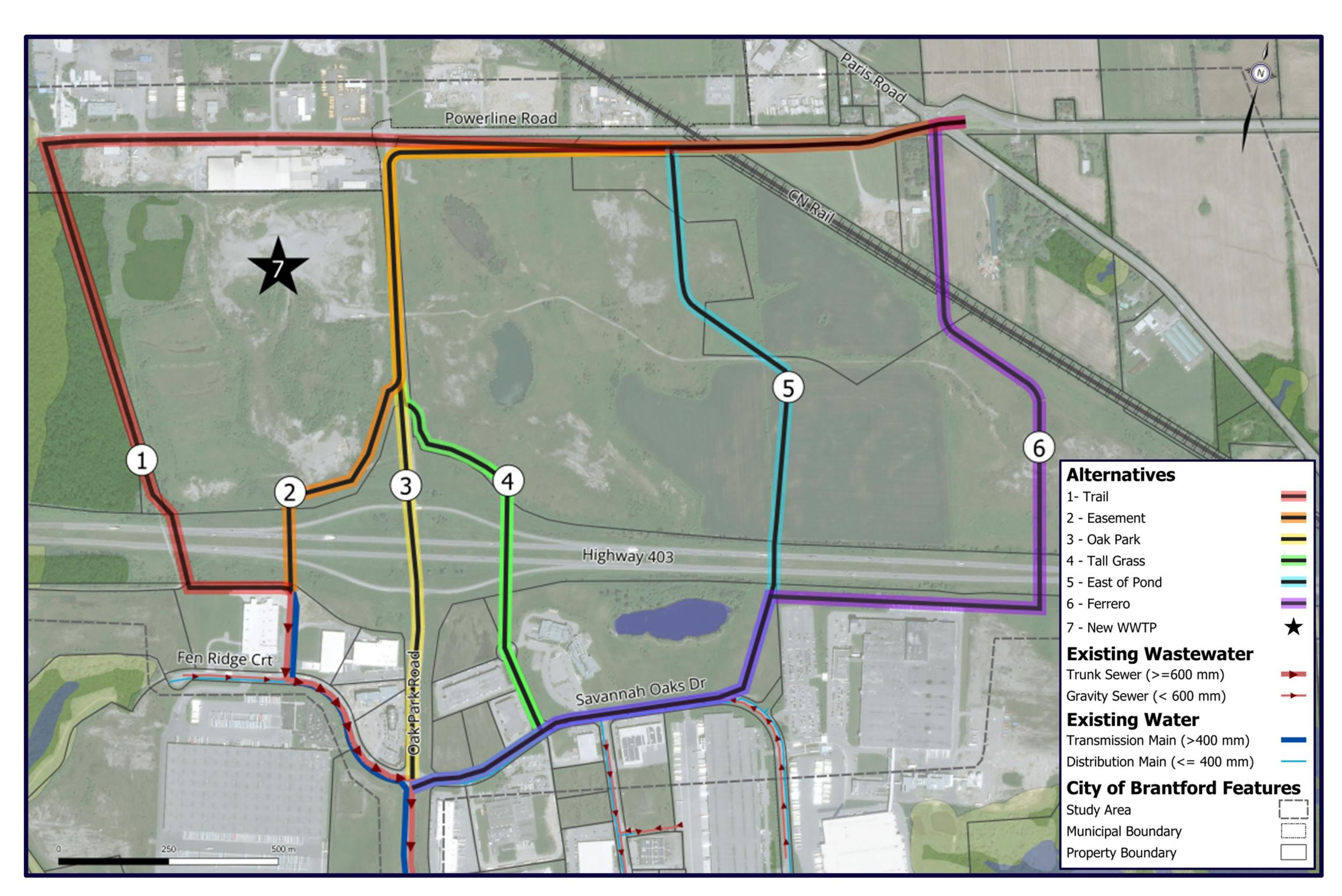
- Oak Park Road Widening
- Powerline Road Widening



Water / Wastewater Long List of Alternatives – Oak Park Road and Powerline Road Projects



- Watermain and sewer alignments are coupled for construction and phasing synergies
- Long list alignments provide a highlevel representation of the general alignment
- Oak Park Road projects were screened based on Highway 403 crossing location
- 1. Alternative alignment along SC Johnson Trail
- 2. Alternative alignment using existing City easement
- 3. Alternative alignment along Oak Park Road, through Highway 403 interchange
- 4. Alternative alignment along Tall Grass Court
- 5. Alternative alignment crossing east of the Savannah Oaks pond
- 6. Alternative alignment crossing east of Ferrero Canada building
- 7. Consideration for a new Wastewater Treatment Plant (Wastewater Alternatives)



Alignments shown represent the entirety of water and wastewater infrastructure for both the Oak Park Road and Powerline Road projects.



Water / Wastewater Screening Criteria & Results – Oak Park Road Projects



Screening Criteria

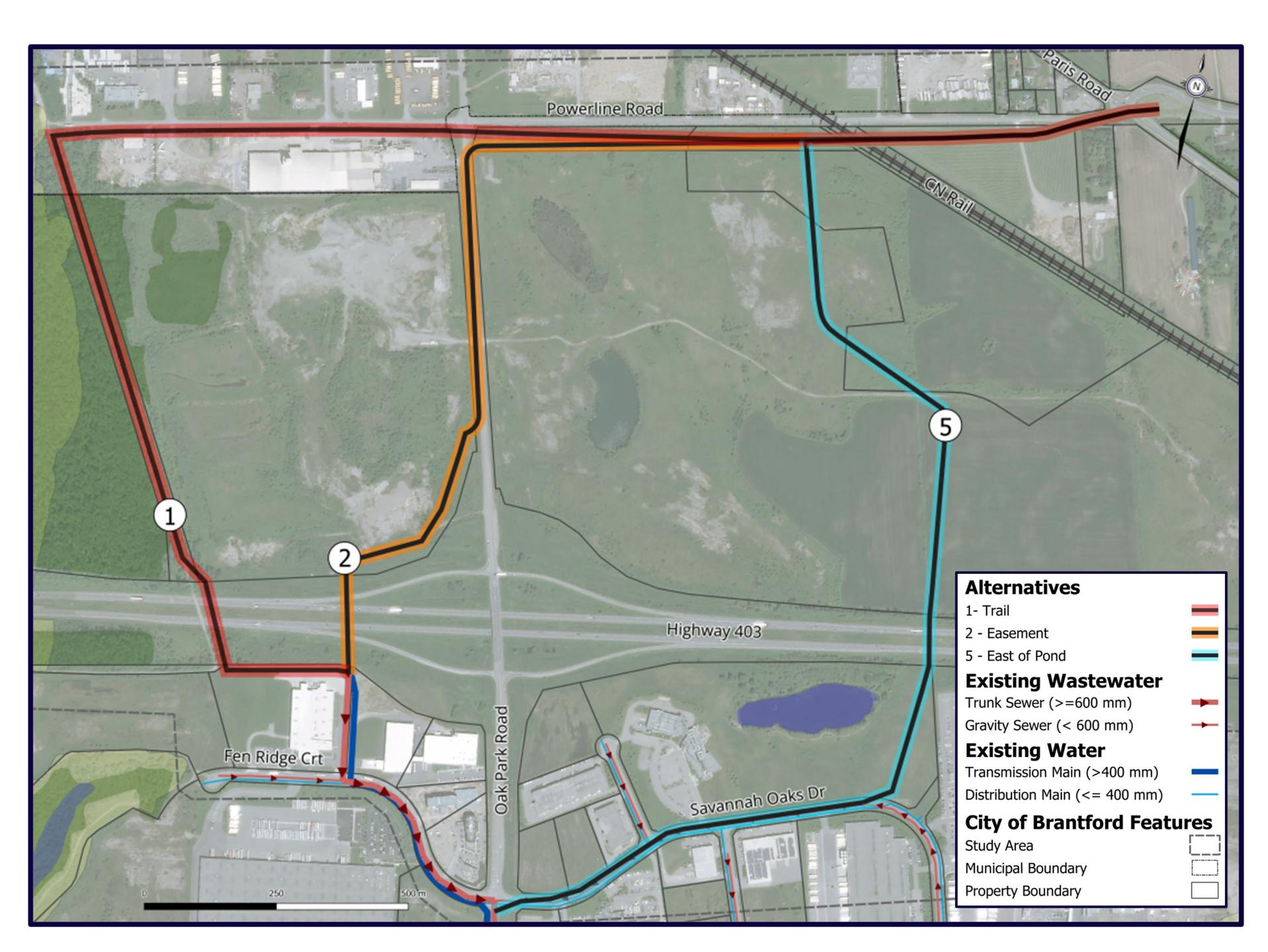
- ✓ Feasibility of Highway 403 Crossing
- ✓ Adequately Supports External Servicing
- ✓ Minimizes Property and Easement Requirements
- ✓ Feasibility of Connection to Existing Trunk Infrastructure
- ✓ Minimizes Construction Impacts
- ✓ Minimizes Environmental Impacts
- ✓ Supports Internal Servicing
- ✓ Limits Disruption to External Infrastructure

Alternative	Screening Result
1 – Trail	Carried Forward
2 - Easement	Carried Forward
3 – Oak Park	Not Carried Forward: Highway 403 crossing through Oak Park Road interchange; Significant construction impacts
4 – Tall Grass	Not Carried Forward: Highway 403 crossing through Oak Park Road interchange
5 – East of Pond	Carried Forward
6 - Ferrero	Not Carried Forward: Significant property and easement requirements, difficult connection to existing trunk infrastructure, challenging to service internal site
7 – New WWTP	Not Carried Forward: Significant property and easement requirements, significant construction and environmental impacts

Water / Wastewater Short List of Alternatives – Oak Park Road Projects



- The water and wastewater alignments evaluations considered the joint impacts and construction as they will be constructed together (construction phasing, etc.).
- An evaluation of the full combined water and wastewater alignment was completed to identified the preferred alternative. Constraints along Powerline Road were common to all alternatives and the preferred alignment is highly dependent on the outcomes of the Powerline Road Widening. Whereas the Highway 403 constraints for each alignment are independent.
- The Powerline Road Trunk Sewer project was added following Notice of Commencement and grouped with the Powerline Road Trunk Watermain to encourage development efficiencies north of Highway 403.
- The Oak Park Road water and wastewater projects are being completed first to encourage development north of Highway 403 to occur expeditiously.
- Following the identification of the preferred Powerline Road design concept, the Powerline Road water and wastewater alignments will be finalized to align with the new Powerline Road design.
- At this PIC, the preferred alternatives are shown for the Oak Park Road Trunk Watermain and Oak Park Road Trunk Sewer. The Powerline Road Trunk Watermain and Powerline Road Trunk Sewer will be further developed following the identification of the preferred Powerline Road design concept.



Alignments shown represent the entirety of water and wastewater infrastructure for both the Oak Park Road and Powerline Road projects.



Water / Wastewater Alternative 1 – Oak Park Road Projects

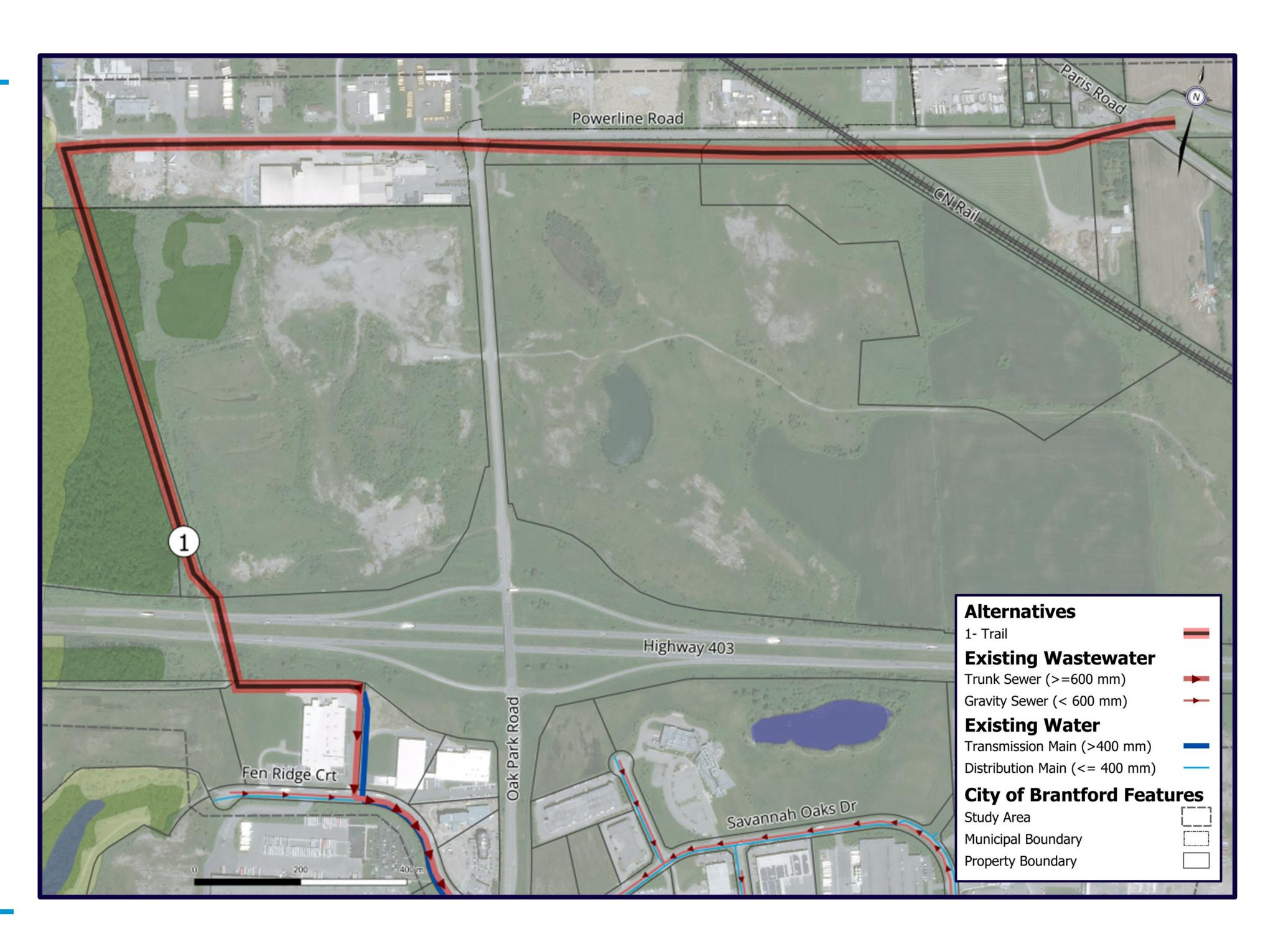


Advantages

- Aligns with existing trunk water and wastewater infrastructure
- Minimizes construction impacts along Oak Park Road
- Avoids interchange footprint
- Partially aligns with local water and wastewater servicing strategy

Disadvantages

- Significant easement/property acquisition requirements
 - Private Property
 - SC Johnson Trail
 - County of Brant Powerline Road
- Difficulty in achieving 14 m setback from MTO right-of-way
- Impacts due to alignment through Provincially Significant Woodland
 - Tree clearing required along SC Johnson Trail
 - Higher potential to affect Species at Risk
- Requires closure of the SC Johnson Trail
- Construction within areas of cultural significance and archaeological potential
- Impact to businesses along Fen Ridge Court
- Siphon required under Highway 403 (Wastewater)
- Longest route alignment
- Highest cost due to length and tunnel requirements





Water / Wastewater Alternative 2 – Oak Park Road Projects

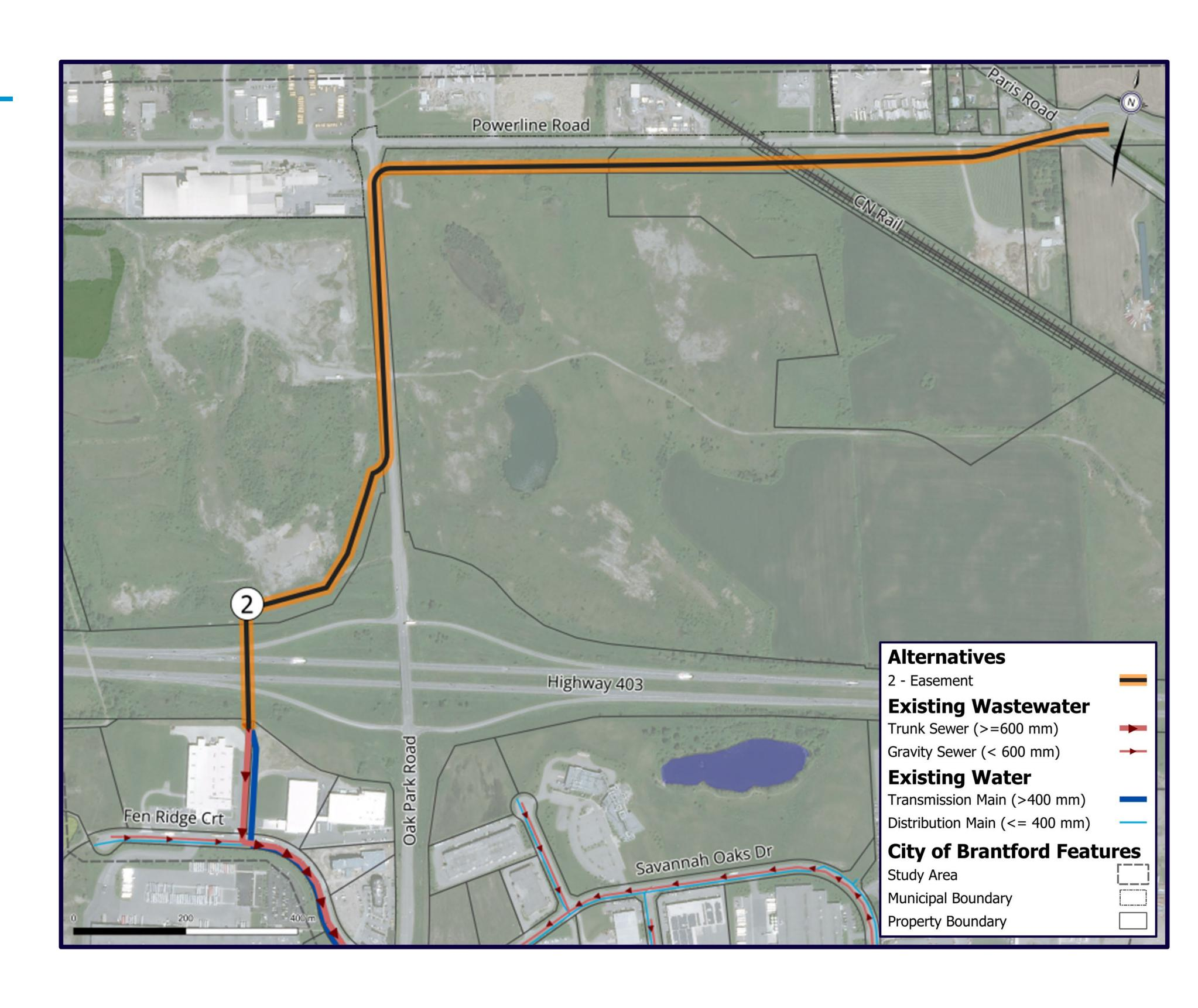


Advantages

- Aligns with existing trunk water and wastewater infrastructure
- Minimizes total easement / property acquisition requirements
- Shortest route alignment
- Lowest impact to environmental features
- Avoids areas of cultural significance and archaeological potential
- Lowest cost due to shortest distance

Disadvantages

- Siphon required under Highway 403 (Wastewater)
- Partially within interchange footprint
- Impact to businesses along Fen Ridge Court





Water / Wastewater Alternative 3 – Oak Park Road Projects

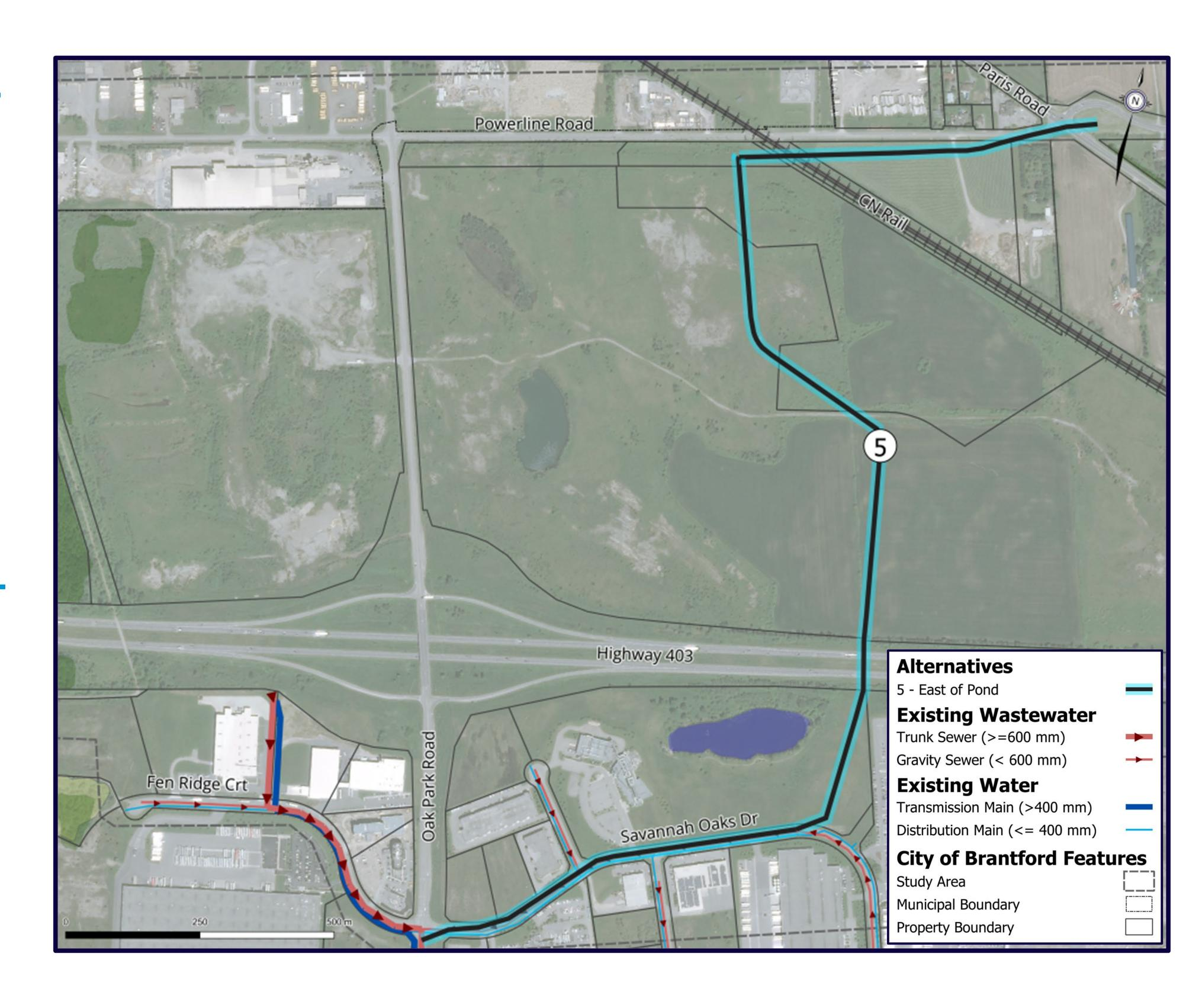


Advantages

- Avoids interchange footprint and achieves 14 m setback from MTO right-of-way
- Avoids need for siphon under Highway 403 (wastewater)
- Avoids areas of cultural significance and archaeological potential
- Opportunity for open-cut construction through development lands, decreasing cost

Disadvantages

- Moderate easement / property acquisition requirements
- Does not align with existing trunk water and wastewater infrastructure, requiring replacement and / or twining of existing infrastructure on Savannah Oaks Drive
- Significant construction impacts
 - Closure of Oak Park Road
 - Disruption to businesses along Savannah Oaks Drive
- Proximity to existing pond south of Highway 403
- Potential for additional required pumping to service Development lands (wastewater)
- Increase in cost compared to Alternative 2 due to length





Water / Wastewater Evaluation Criteria – Oak Park Road Projects



The short-listed water and wastewater alignment were evaluated according to the criteria shown, with each category being considered equally. The highest score identifies the preferred option.



Social / Cultural



Technical Feasibility

- Minimizes impacts to residents and businesses, including feedback from community
- Manages and minimizes construction impacts
- Protects built heritage resources and cultural heritage landscapes
- Protects Indigenous Rights, Indigenous Community interests, and archeological resources

- Meets existing and future servicing needs
- Provides ease of connection to County of Brant
- Aligns with planned system strategy and configuration, including consistency with City Planning and Policies
- Provides reliable servicing
- Minimizes conflict with existing infrastructure and utilities
- Ease of property / land acquisition
- Minimizes and manages construction risk



Environmental Impacts



Financial Feasibility

- Protects environmental and natural heritage features
- Protects significant wildlife, wildlife habitat, Species at Risk, fish and fish habitat
- Minimizes climate change impacts

Low lifecycle cost, including capital and operating & maintenance



Oak Park Road Trunk Watermain Evaluation



Evaluation Category	1 – Trail	2 – Easement	5 – East of Pond	
Technical Feasibility	 Requires alignment along SC Johnson Trail Significant easement requirements Difficulty in achieving 14 m setback from MTO ROW 	 Shortest possible route alignment Aligns with existing trunk water infrastructure 	Conflicts with existing infrastructure on Savannah Oaks Drive	
Environmental Impacts	 Significant environmental impacts due to alignment through Provincially Significant Woodland Tree clearing required along SC Johnson Trail Higher potential to affect Species at Risk 	Lowest impact to environmental features	 Proximity to existing pond south of Highway 403 	
Social / Cultural Impacts	 Requires closure of the SC Johnson Trail Construction within areas of cultural significance and archaeological potential Impact to businesses along Fen Ridge Court 	 Shortest possible route alignment Minimizes impact to businesses along Savannah Oaks Drive Avoids areas of cultural significance and archaeological potential 	 Impact to businesses along Savannah Oaks Drive Required closure of Oak Park Road Avoids areas of cultural significance and archaeological potential 	
Financial Viability	 Increase in cost compared to Alternative 2 due to length 	Lowest cost due to shortest distance	 Increase in cost compared to Alternative 2 due to length 	
Evaluation Result	Not Carried Forward	Carried Forward: Preferred Alternative	Not Carried Forward	

Table Legend			
	Minimal impacts		
	Moderate impacts		
	Significant impacts		



Oak Park Road Trunk Sewer Evaluation



Evaluation Category	1 — Trail	2 – Easement	5 – East of Pond	
Technical Feasibility	 Requires alignment along SC Johnson Trail Significant easement requirements Difficulty in achieving 14m setback from MTO ROW Siphon required under Highway 403 	 Shortest possible route alignment Align with existing trunk wastewater infrastructure Siphon required under Highway 403 	 Conflicts with existing infrastructure on Savannah Oaks Drive Does not align with development servicing strategy Avoids siphon under Highway 403 	
Environmental Impacts	 Significant environmental impacts due to alignment through Provincially Significant Woodland Tree clearing required along SC Johnson Trail Higher potential to affect Species at Risk 	Lowest impact to environmental features	 Proximity to existing pond south of Highway 403 	
Social / Cultural Impacts	 Requires closure of the SC Johnson Trail Construction within areas of cultural significance and archaeological potential Impact to businesses along Fen Ridge Court 	 Shortest possible route alignment No impact to businesses along Savannah Oaks Drive Avoids areas of cultural significance and archaeological potential 	 Impact to businesses along Savannah Oaks Drive Requires closure of Oak Park Road Avoids areas of cultural significance and archaeological potential 	
Financial Viability	 Increase in cost compared to Alternative 2 due to length 	Lowest cost due to shortest distance	 Increase in cost compared to Alternative 2 due to length 	
Evaluation Result	Not Carried Forward	Carried Forward: Preferred Alternative	Not Carried Forward	

Table Legend			
	Minimal impacts		
	Moderate impacts		
	Significant impacts		



Water / Wastewater Preferred Alternative – Oak Park Road Projects

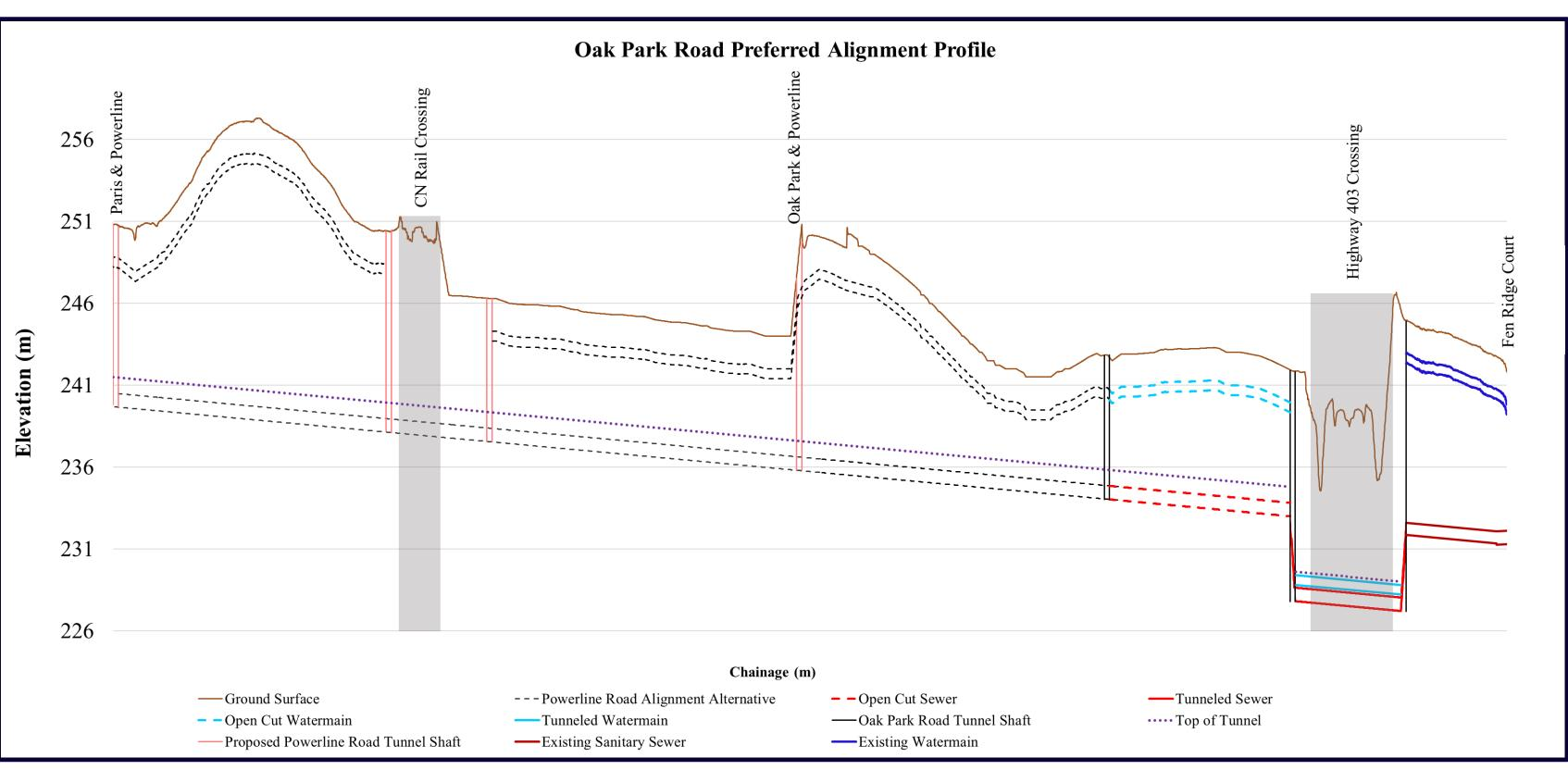


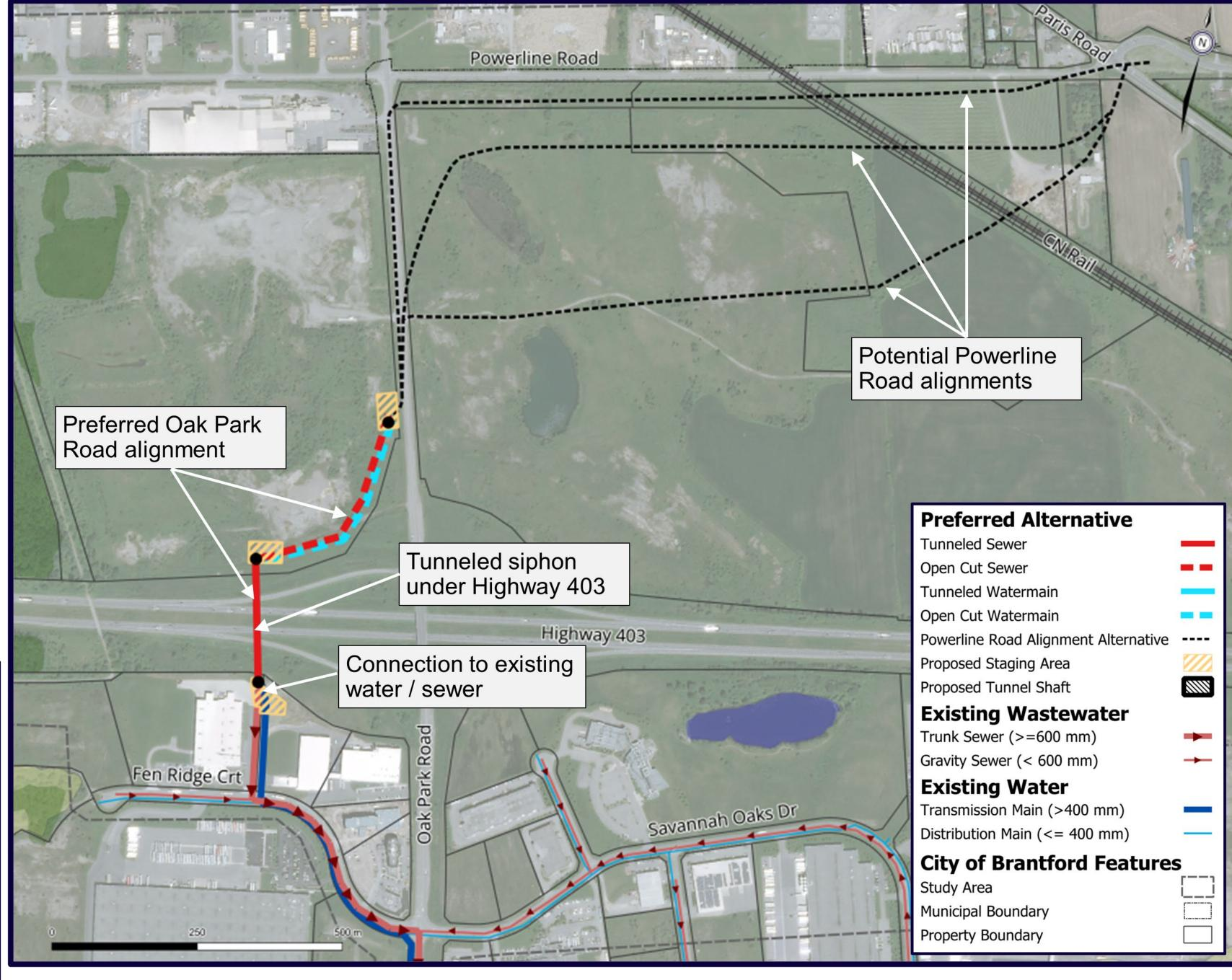
Preferred Alternative

The preferred alternative alignment and profile for the Oak Park Road Trunk
 Watermain and Oak Park Road Trunk Sewer is shown to the right.

Next Steps

- The Powerline Road Trunk Watermain and Powerline Road Trunk sewer potential alignments are also shown. The final alignment for the Powerline Road projects will be determined in conjunction with the Powerline Road Widening project.
- Oak Park Road Widening and Powerline Road Widening projects will undergo review of alternative design concepts. When the preferred design concept has been determined, the Powerline Road Trunk Watermain and Powerline Road Trunk Sewer projects will be finalized.









Stormwater Project





Stormwater Problem & Opportunity Statements



Northwest Municipal Expansion Services

Water Projects

- Oak Park Road Trunk Watermain
- Powerline Road Trunk Watermain

Stormwater Project

Stormwater Management in Grand River Northwest Catchment

Identify and develop a holistic stormwater management strategy for the lands in the City's Grand River Northwest Catchment with consideration for stormwater flows, water quality, groundwater recharge, source water protection, risk management, and the potential impact of climate change on storm characteristics.

Wastewater Projects

- Oak Park Road Trunk Sewer
- Powerline Road Trunk Sewer

Transportation Projects

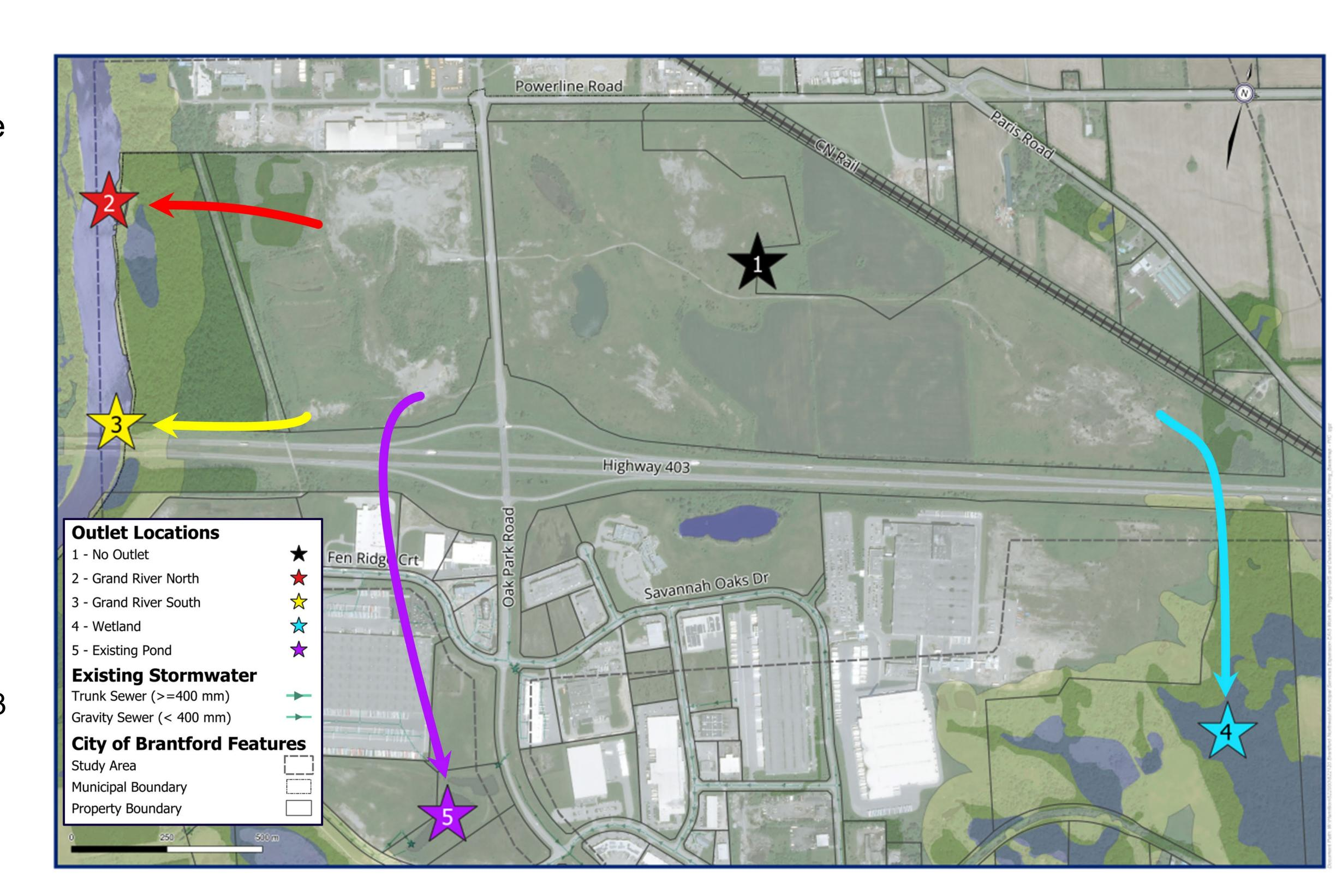
- Oak Park Road Widening
- Powerline Road Widening



Stormwater Long List of Alternatives



- Future development requires identification of an appropriate management strategy to safely manage stormwater flows while addressing watershed quantity and quality requirements.
- Focus of the stormwater solution is to provide an appropriate outlet for storm flows which can manage flows from the development and upstream County of Brant lands.
 - 1. No outlet all water infiltrates
 - 2. Outlet to the Grand River on the north side of the study area
 - 3. Outlet to the Grand River on the south side of the study area, utilizing a Highway 403 drainage ditch
 - 4. Outlet to the wetland southeast of the study area
 - 5. Outlet to an existing stormwater management pond, requiring crossing of Highway 403





Stormwater Screening Criteria & Results



Screening Criteria

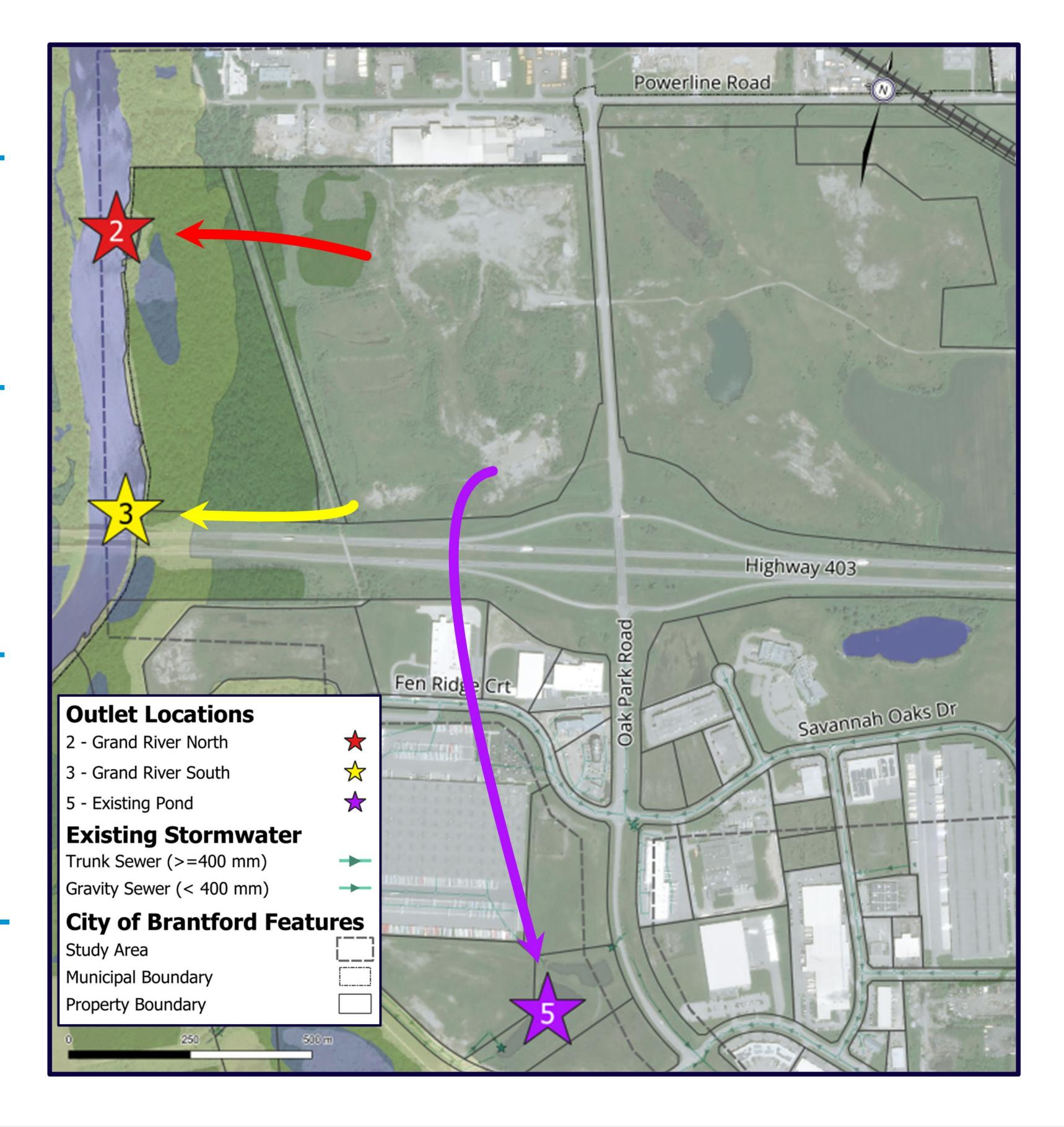
- ✓ Addresses Flooding Risk
- ✓ Outlet Capacity and Management Requirements
- ✓ Maintains Existing Hydrology
- ✓ Integration with Internal (Private) Servicing
- ✓ Integration with External Servicing
- ✓ Minimizes External Property and Easement Requirements
- ✓ Construction Impacts and Complexity
- ✓ Minimizes Environmental and Cultural Impacts

Alternative	Screening Result	
1 – No Outlet	Not Carried Forward: Unlikely to provide adequate flooding protection	
2 – Grand River North	Carried Forward	
3 – Grand River 403	Carried Forward	
4 – Southeast Wetland	Not Carried Forward: Limited outlet capacity, significant regrading required, environmental and cultural impacts	
5 – Existing Pond	Carried Forward	

Stormwater Short List of Alternatives



	Advantages	Disadvantages
Option 2	 Provides adequate flooding protection No constraints regarding outlet capacity Furthest outlet from water intake 	 Easement / land acquisition needs to accommodate new outlet Construction within Provincially Significant Woodland Potential environmental and cultural impacts due to new outlet
Option 3	 Provides adequate flooding protection No constraints regarding outlet capacity 	 Easement required for construction, particularly along Highway 403 Potential for extensive drainage infrastructure upgrades along Highway 403 Potential environmental and cultural impacts due to new outlet
Option 5	 Limited environmental and cultural impacts due to use of existing infrastructure / outlet Potential synergies with W/WW crossing 	 Further investigation required to determine outlet capacity Existing outlet and storm sewer capacity may limit flooding protection Construction impacts south of Highway 403





Stormwater Evaluation Criteria





Social / Cultural

Technical Feasibility

- Minimizes impacts to residents and businesses, including feedback from community
- Manages and minimizes construction impacts
- Protects built heritage resources and cultural heritage landscapes
- Protects Indigenous Rights, Indigenous Community interests, and archeological resources

- Meets existing and future servicing needs
- Aligns with planned system strategy and configuration, including consistency with City Planning and Policies
- Provides adequate flooding protection
- Maintains baseflow needs
- Minimizes impacts downstream of outlet
- Minimizes conflict with existing infrastructure and utilities
- Optimizes useable land while limiting additional infrastructure and / or regrading
- Minimizes and manages construction risk



Environmental Impacts



Financial Feasibility

- Protects environmental and natural heritage features
- Protects significant wildlife, wildlife habitat, Species at Risk, fish and fish habitat
- Minimizes climate change impacts

Low lifecycle cost, including capital and operating & maintenance



Stormwater Next Steps



- Completion of the 12-month groundwater monitoring program in July
- Continued engagement with Rights Holders
- Continued discussions with stakeholders, including Grand River Conservation Authority
- Further investigation into the feasibility of connecting to the existing City stormwater management pond south of Highway 403
- Identification of preferred alternative, including outlet location, downstream impacts, needs for external stormwater infrastructure, and land acquisition
- Presentation of preferred alternative at PIC 2





Transportation Projects





Transportation Problem & Opportunity Statements



Northwest Municipal Expansion Services

Water Projects

- Oak Park Road Trunk Watermain
- Powerline Road Trunk Watermain

Stormwater Project

Stormwater Management in Grand River Northwest Catchment

Wastewater Projects

- Oak Park Road Trunk Sewer
- Powerline Road Trunk Sewer

Transportation Projects

Oak Park Road Widening

Identify and develop the proposed Oak Park Road improvement strategy to support the north-south arterial link and highway connection to the future development lands north of Highway 403, with consideration for the Citywide transportation strategy, including traffic capacity and operational needs, active transportation, goods movement, opportunities for transit improvements and benefit to existing and future users.

Powerline Road Widening


Identify and develop the proposed Powerline Road improvement strategy to support the east-west arterial link and access to the future development lands north of Highway 403, with consideration for the Citywide transportation strategy including traffic capacity and operational needs, active transportation and goods movement, opportunities for transit improvements, as well as considering constraints such as the railway crossing, hydro corridors along Powerline Road and the associated hydro substations.



Existing Conditions – Transportation Oak Park Road



- Study area is approximately 2.0 km from Powerline Road to Hardy Road.
- Existing ROW: 30m north of Highway 403 and 60m south of Highway 403.
- Designated as a north-south minor arterial road connecting County of Brant to City of Brantford.
- Posted Speed Limit 70km/h north of the interchange, 60km/h south of the interchange.
- Two lanes cross section (except in the vicinity of the interchange with Highway 403 to accommodate interchange movements).
- 4 intersections within study area (3 signalized, 2 unsignalized).
- No current transit routes, no active transportation facilities.



Oak Park Road at overpass bridge over Highway 403, looking north




Oak Park Road at Powerline Road, looking south


Existing Conditions – Transportation Powerline Road



- Study area is approximately 1.25km from Oak Park Road to Paris Road.
- Existing ROW varies: generally at 19m west of the rail crossing and 27m east of the rail crossing.
- Designated as an east-west major arterial road across the City of Brantford.
- Skewed CN railway crossing.
- Posted Speed Limit 60km/h on the west stretch of Powerline Road, changes to 70km/h approaching the railway crossing.
- Two lane, bi-directional cross section.
- 2 intersections within study area (1 signalized, 1 unsignalized).
- Major utilities on both sides within ROW (Hydro One transmission towers, GrandBridge Energy distribution poles, and two transformer substations).
- No current transit routes, no active transportation facilities.



Powerline Road at Oak Park Road, looking east




Powerline Road west of Paris Road, looking west



Transportation Analysis



- City of Brantford Transportation Master Plan (2021) considered overall travel demand and identified that 4-lanes are required on both Oak Park Road (short term) and Powerline Road (mid term) to accommodate growth.
- In an EA completed in 2006 by the Ministry of Transportation, the interchange at Oak Park Road and Highway 403 was proposed to have an ultimate design of a Parclo A4. This interchange was recently improved as per the image on the right.
- In our traffic analysis, we took a closer look at the study area of Oak Park Road and Powerline Road to better understand future needs in the 18-year (2041) and 28-year horizon (2051).
- By 2051, all study area intersections are expected to operate over capacity with long delays and queues exceeding the available storage lengths.
- Traffic analysis confirmed the need for four lanes, updated intersection control and some interchange upgrades to accommodate growth and improve traffic operations in the future.



Oak Park Road, Highway 403 interchange

Alternative Solutions - Oak Park Road



- Do Nothing: maintain existing conditions of Oak Park Road.
- Intersection Improvements Only: improve existing intersection controls as well as adding turning lanes if needed/feasible.
- Upgrade Parallel Road: upgrade parallel road beyond planned improvements such as Paris Road.
- Widening with AT: widen Oak Park Road from 2 to 4 lanes, provide active transportation facilities, without any interchange improvements.
- Widening with AT and Interchange Improvements: widen Oak Park Road, provide active transportation facilities, with interchange improvements per previously approved MTO EA Study.

Alternative Solutions – Powerline Road






- Intersection Improvements Only: improve existing intersection controls as well as adding storage facilities if needed/feasible.
- Upgrade Parallel Road: upgrade parallel road beyond planned improvements such as Hardy Road.
- New East-West Road: provide a new east-west road on a different corridor between Oak Park Road and Paris Road, south of Powerline Road.
- Widening with AT: widen Powerline Road from 2 to 4 lanes and provide active transportation facilities.

Factors for Assessment and Evaluation - Transportation





Social / Cultural



Technical Feasibility

- Consistency with City Planning and Policies
- Potential to impact archaeological resources
- Potential to impact built heritage resources or cultural heritage landscapes
- Indigenous Community interests and rights
- Community input and feedback
- Opportunities for streetscape enhancements

- Maintain or improve traffic operations and road safety
- Ability to accommodate active transportation facilities and improve network continuity and accessibility
- Consideration of tie-in with new municipal services
- Potential impact to utilities, specifically Hydro One transmission towers and GrandBridge Energy distribution poles.



Environmental Impacts



Financial Feasibility

- Climate change considerations
- Potential to impact significant natural features
- Potential impact to fish and fish habitat
- Potential to impact significant wildlife, wildlife habitat and Species at Risk (SAR)

- Potential property impacts
- Capital, operating and maintenance costs



Alternative Solutions Evaluation – Oak Park Road



Alternative Solutions	Key Considerations	Addresses Problems and Opportunities?
Alternative 1: Do Nothing	 Not consistent with City planning policies Does not address the capacity needs within the study area 	X: Not Carried Forward
Alternative 2: Intersection Improvements Only	 Improves efficiency and safety of transportation network However, intersections would still operate with long delays and queues in future without capacity improvements 	X: Not Carried Forward
Alternative 3: Upgrade Parallel Road	 Parallel roads do not provide the same function and Hwy 403 connectivity as Oak Park Road Does not address future transportation needs on Oak Park Road 	 Already being implemented through other City programs and initiatives
Alternative 4: Widening with AT	 Addresses transportation needs by providing additional capacity on Oak Park Road and encourages multi-modal transportation However, does not address turning movement capacity at the Hwy 403 interchange 	X: Not Carried Forward
Alternative 5: Widening with AT and Interchange Improvements	 Addresses transportation needs by providing additional capacity on Oak Park Road and Hwy 403 interchange improvements 	√: Carried Forward

Alternative Solutions Evaluation – Powerline Road



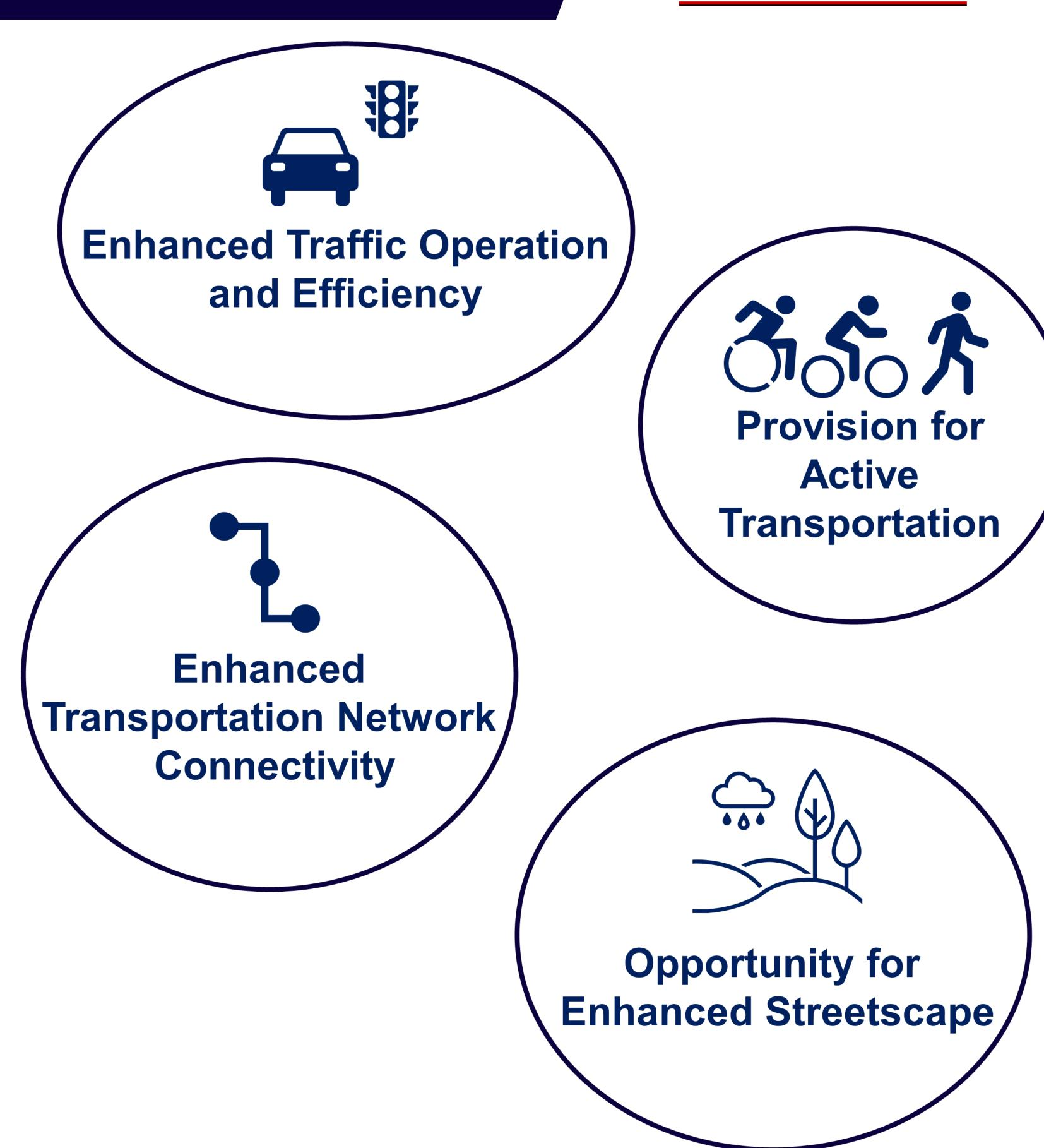
Alternative Solutions	Key Considerations	Addresses Problems and Opportunities?
Alternative 1: Do Nothing	 Does not align with City planning Does not address the capacity needs within the study area 	X: Not Carried Forward
Alternative 2: Intersection Improvements Only	 Improves efficiency and safety of transportation network However, intersections would still operate with long delays and queues in future without capacity improvements 	X: Not Carried Forward
Alternative 3: Upgrade Parallel Road	 Parallel roads do not provide the same function and east-west connectivity as Powerline Road Does not address future transportation needs on Powerline Road 	X: Not Carried Forward
Alternative 4: New East-West Road	 New east-west road would not have the same connectivity across the City as Powerline Road 	X: Not Carried Forward
Alternative 5: Widening with AT	 Addresses need by providing additional capacity on Powerline Road to accommodate increasing travel demand due to growth of surrounding community 	√: Carried Forward

Recommended Planning Solution – Transportation



The recommended planning alternatives for Oak Park Road and Powerline Road are **Alternative 5**:

- Widen from 2 to 4 lanes to provide additional travel lanes
- Improved connection to Hwy 403
- Provide facilities for pedestrians, cyclists, mobility devise users and other non-vehicular travel including meeting current design and accessibility requirements
- Improve intersections to enhance operations and efficiency, including the provision of turn lanes
- Widened roadways provide opportunity for enhanced streetscape





Design Considerations – Transportation



Design Alternatives will be developed and evaluated in the next phase of the EA Study. Design considerations are as follows:



Technical



Design and Maintenance

- Minimize impacts to utilities
- Conform to setbacks and standards
- Minimize impact to Hwy 403 bridge
- Minimize impact to interchange
- Improve capacity and flow of traffic



Social / Cultural

- Minimize impacts to private property (existing and future development)
- Create an efficient cycling and pedestrian environment including at intersections
- Conserve significant built heritage resources, cultural heritage landscapes, and archaeological resources

- Meet applicable standards (design, accessibility, safety, etc.)
- Future maintenance and cost of all components including cycling facilities, sidewalks, streetscape
- Stormwater management and integration with development
- Future maintenance requirements for water and wastewater servicing



Access Management

- Consider access to substations and utilities
- Integrate with future and existing development (e.g. access needs)



How to Stay Involved



Project Next Steps

- Continued discussions with Rights Holders and stakeholders
- Selection of preferred design concept for Oak Park Road Widening and Powerline Road Widening
- Selection of preferred alternative for Stormwater Management in Grand River Northwest Catchment project
- Finalization of Powerline Road Trunk
 Watermain and Powerline Road Trunk Sewer projects

Do you have any questions, comments, or want to stay up to date?

Please contact us anytime!

City Contact

Guangli Zhang

Senior Project Manager

City of Brantford

324 Grand River Ave

Brantford, ON, N3T 4Y8

519-759-4150 ext. 5705

S

NWServiceExpansion@brantford.ca

Consultant Contact

Julien Bell

Project Manager

GM BluePlan Engineering Limited

1266 South Service Rd, Unit C31

Stoney Creek, ON, L8E 5R9

416-254-6247

Julien.Bell@gmblueplan.ca

Additional project information can be found on the project website: Brantford.ca/NWServicesExpansion

